PUBLIC NOTICE



US Army Corps of Engineers ® New England District 696 Virginia Road Concord, MA 01742-2751 Comment Period Begins: June 2, 2020 Comment Period Ends: July 2, 2020 File Number: NAE-2015-02009 In Reply Refer To: Ruth Brien Phone: (978) 318-8054 E-mail: ruthann.a.brien@usace.army.mil

The District Engineer has received a permit application to conduct work in waters of the United States from The City of Boston Public Works Department, Boston City Hall, 1 City Hall Square, Boston, MA. This work is proposed in Fort Point Channel on the Northern Avenue Bridge in Boston, Massachusetts. The site coordinates are: Latitude 42.354484, Longitude -71.049435.

The proposed work will involve the removal of the existing deteriorated swing bridge and the installation of a stationary replacement bridge with a promenade. The Corps will evaluate the bridge removal activities under Section 10 of the Rivers and Harbors Act and Section 404 of the Clean Water Act; and discharge of fill material associated with the bridge replacement work under the authority of Section 404 of the Clean Water Act. The United States Coast Guard (USCG) will have primary authority for overseeing the construction of the new bridge over a navigable water. The proposed work will include the removal of the bridge Tender's House north of the bridge, removal down to 2 feet below the mudline, removal of the approximately 300 existing wooden pilings that support the current bridge in its open position and the Bridge Tender's House. The replacement work will involve the installation of six new piers to support the new bridge structure and the installation of approximately 130 14" diameter steel pipes to support the promenade and new fender system.

The existing Northern Avenue Bridge provided vehicular access across Fort Point Channel until 1997 when it was no longer deemed safe. The adjacent Evelyn Moakley bridge was built in the 1990's to handle this vehicular traffic. The Northern Avenue Bridge was then used as a pedestrian bridge until the structure became too dilapidated and was closed to pedestrians in 2014. Since then it has been left in the open position. The primary purpose of the proposed replacement bridge with promenade will be to provide pedestrian and bicycle access and enjoyment of the waterfront but it will also allow for potential bus transit access.

The new proposed bridge will have a travel width of 40-feet as it enters Fort Point Channel from the west, and will gradually divide into two separate travel lanes measuring 24 feet wide each, which separate in the middle and then will join back together again at the eastern extent of the promenade. Walkways down to the promenade will be located at the points where the travel lanes separate. The promenade will be 432 feet long and 80 feet wide. The new bridge design will be reminiscent of aspects of the existing historic bridge by utilizing roof elements that evoke the shape and elevational profile of the existing bridge truss and by using some pieces from the existing bridge in the new bridge design. It will be higher over the primary navigational crossing to allow for a fixed bridge and for climate resiliency.

The existing superstructure will be removed via barge-mounted cranes, loaded onto barges in sections, and then taken to Dry Dock 4 located at 290R Northern Avenue in Boston where the superstructure will be

dis-assembled and de-leaded. The Bridge Tender's House will also be demolished at this time. Steel sheeting cofferdams will then be installed around the existing bridge piers to facilitate their demolition and around the locations of the proposed new piers. A cofferdam system will also be installed along the eastern and western seawall to facilitate the reconstruction of the abutments. Installation of the new piers will require foundation excavation, installation of approximately 160 18" diameter steel pipes, and the pouring of concrete. Demolition of the old piers will require excavation down to 2 feet below the mudline and then backfilling with clean, suitable material. Up to 2,407 cubic yards of material will be excavated over 38,741 square feet of subtidal bottom to perform the work. This material will be taken to Dry Dock 4 to be dewatered and then disposed of at an approved facility.

The work is shown on the enclosed plans entitled "CITY OF BOSTON PUBLIC WORKS DEPARTMENT PLANS FOR ENVIRONMENTAL PERMITTING NORTHERN AVENUE BRIDGE REPLACEMENT PROJECT," on 28 sheets, and dated "MAY 18, 2020."

AUTHORITY

Permits are required pursuant to:

- X Section 10 of the Rivers and Harbors Act of 1899
- X Section 404 of the Clean Water Act
- Section 103 of the Marine Protection, Research and Sanctuaries Act.
- X Section 14 of the Rivers and Harbors Act of 1899 (33 USC 408)

The decision whether to issue a permit will be based on an evaluation of the probable impact including cumulative impacts of the proposed activity on the public interest. That decision will reflect the national concern for both protection and utilization of important resources. The benefit which reasonably may be expected to accrue from the proposal must be balanced against its reasonably foreseeable detriments. All factors which may be relevant to the proposal will be considered, including the cumulative effects thereof; among those are: conservation, economics, aesthetics, general environmental concerns, wetlands, historic properties, fish and wildlife values, flood hazards, floodplain values, land use, navigation, shoreline erosion and accretion, recreation, water supply and conservation, water quality, energy needs, safety, food and fiber production, mineral needs, considerations of property ownership and, in general, the needs and welfare of the people.

The U.S. Army Corps of Engineers, New England District (Corps), is soliciting comments from the public; Federal, state, and local agencies and officials; Indian Tribes; and other interested parties in order to consider and evaluate the impacts of this proposed activity. The Corps will consider all comments received to determine whether to issue, modify, condition or deny a permit for this proposal. To make this decision, comments are used to assess impacts on endangered species, historic properties, water quality, general environmental effects, and the other public interest factors listed above. Comments are used in the preparation of an Environmental Assessment and/or an Environmental Impact Statement pursuant to the National Environmental Policy Act. Comments are

CENAE-R FILE NO. NAE-2015-02009

also used to determine the need for a public hearing and to determine the overall public interest of the proposed activity.

Where the activity involves the discharge of dredged or fill material into waters of the United States or the transportation of dredged material for the purpose of disposing it in ocean waters, the evaluation of the impact of the activity in the public interest will also include application of the guidelines promulgated by the Administrator, U.S Environmental Protection Agency, under authority of Section 404(b) of the Clean Water Act, and/or Section 103 of the Marine Protection Research and Sanctuaries Act of 1972, as amended.

The activities proposed herein may also require permission from the Corps pursuant to 33 U.S.C. 408 because they will alter or temporarily or permanently occupy or use a Corps federally authorized Civil Works project known as Fort Point Channel, Boston, MA. Section 408 allows the Corps to grant permission for the alteration, occupation, or use of a USACE civil works project if it is determined that the activity will not be injurious to the public interest and will not impair the usefulness of the Federal project. A decision on a Section 408 request is a Federal action, and therefore subject to NEPA and other environmental compliance requirements. The proposed alteration involves the removal and replacement of the Northern Avenue Bridge. The proposed alteration is located in Fort Point Channel, Boston Inner Harbor, Boston, MA. A permit pursuant to Section 10/404/103 shall not be granted until the Section 408 permission is issued. Through this public notice we are soliciting information necessary to inform the Corps evaluation and review. The point of contact for Section 408 issues for this project is Mark Cutter, who can be reached by phone at 978-318-8776 or by email at mark.e.cutter@usace.army.mil

ESSENTIAL FISH HABITAT

The Magnuson-Stevens Fishery Conservation and Management Act, as amended by the Sustainable Fisheries Act of 1996 (Public Law 104-267), requires all federal agencies to consult with the National Marine Fisheries Service on all actions, or proposed actions, permitted, funded, or undertaken by the agency, that may adversely affect Essential Fish Habitat (EFH). Essential Fish Habitat describes waters and substrate necessary for fish for spawning, breeding, feeding or growth to maturity.

The dredging/excavation portion of this project will temporarily impact approximately 38,741_SF of EFH. Loss of this habitat may adversely affect species that use these waters and substrate. However the District Engineer has made a preliminary determination that the site-specific adverse effect will not be substantial. Further consultation with the National Marine Fisheries Service regarding EFH conservation recommendations is being conducted and will be concluded prior to the final decision.

This project will permanently impact 2,488 SF of EFH. However, the removal of the existing bridge piers and 300 wooden pilings will result in the restoration of 3,913 SF of EFH. This habitat consists of sand and silt. Therefore the District Engineer has made a preliminary determination that the site-specific adverse effect will not be substantial. Further consultation with the National Marine Fisheries Service regarding EFH conservation recommendations is being conducted and will be concluded prior to the final decision.

NATIONAL HISTORIC PRESERVATION ACT

Based on his initial review, the District Engineer has determined that the proposed work will impact properties listed in, or eligible for listing in, the National Register of Historic Places. Additional review and consultation to fulfil requirements under Section 106 of the National Historic Preservation Act of 1966, as amended, will be ongoing as part of the permit review process.

ENDANGERED SPECIES CONSULTATION

The Corps has reviewed the application for the potential impact on Federally-listed threatened or endangered species and their designated critical habitat pursuant to section 7 of the Endangered Species Act as amended. It is our preliminary determination that the proposed activity for which authorization is being sought is designed, situated or will be operated/used in such a manner that it is not likely to adversely affect a listed species or their critical habitat. We are coordinating with the National Marine Fisheries Service and/or U.S. Fish and Wildlife Service on listed species under their jurisdiction and the ESA consultation will be concluded prior to the final decision.

OTHER GOVERNMENT AUTHORIZATIONS

The states of Connecticut, Maine, Massachusetts, New Hampshire and Rhode Island have approved Coastal Zone Management Programs. Where applicable, the applicant states that any proposed activity will comply with and will be conducted in a manner that is consistent with the approved Coastal Zone Management Program. By this Public Notice, we are requesting the State concurrence or objection to the applicant's consistency statement.

The following authorizations have been applied for, or have been, or will be obtained:

- (X) Permit, license or assent from State.
- (X) Permit from local wetland agency or conservation commission.
- (X) Water Quality Certification in accordance with Section 401 of the Clean Water Act.
- (X) Permit from the USCG under Section 9 of the Rivers and Harbors Act of 1899

COMMENTS

In order to properly evaluate the proposal, we are seeking public comment. Anyone wishing to comment is encouraged to do so. Comments should be submitted in writing by the above date. If you have any questions, please contact Ruth Brien at (978) 318-8054, (800) 343-4789 or (800) 362-4367, if calling from within Massachusetts.

Any person may request, in writing, within the comment period specified in this notice, that a public hearing be held to consider the application. Requests for a public hearing shall specifically state the reasons for holding a public hearing. The Corps holds public hearings for the purpose of obtaining public comments when that is the best means for understanding a wide variety of concerns from a diverse segment of the public.

The initial determinations made herein will be reviewed in light of facts submitted in response to this notice. All comments will be considered a matter of public record. Copies of letters of objection will

CENAE-R FILE NO. NAE-2015-02009

be forwarded to the applicant who will normally be requested to contact objectors directly in an effort to reach an understanding.

THIS NOTICE IS <u>NOT</u> AN AUTHORIZATION TO DO ANY WORK.

Tammy R. Turley Chief, Regulatory Division

If you would prefer not to continue receiving Public Notices by email, please contact Ms. Tina Chaisson at (078) 318 8058 or o mail hor at botting m chaisson@usacc.army mil. You may also check hor

(978) 318-8058 or e-mail her at <u>bettina.m.chaisson@usace.army.mil</u>. You may also check here () and return this portion of the Public Notice to: Bettina Chaisson, Regulatory Division, U.S. Army Corps of Engineers,

696 Virginia Road, Concord, MA 01742-2751.

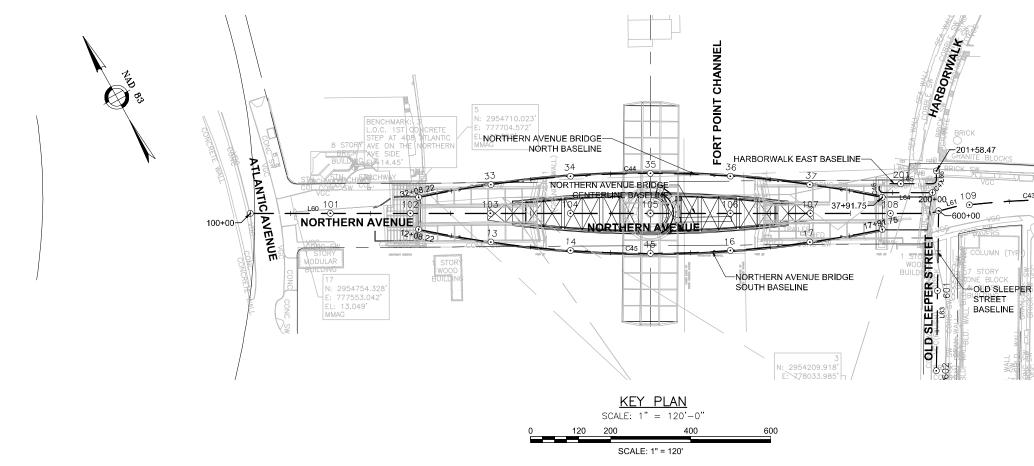
NAME:

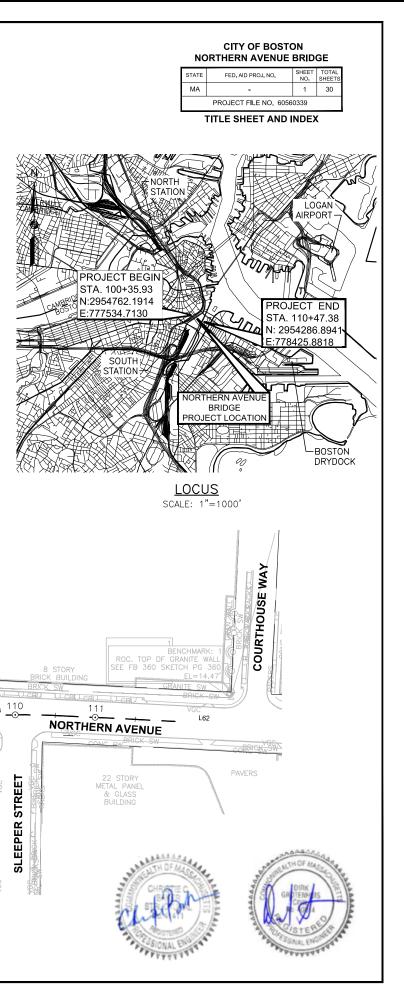
ADDRESS: ______ PHONE: ______

CITY OF BOSTON PUBLIC WORKS DEPARTMENT PLANS FOR ENVIRONMENTAL PERMITTING **NORTHERN AVENUE BRIDGE REPLACEMENT PROJECT** MAY 18, 2020

	<u> </u>
SHEET NO.	DESCRIPTION
1	TITLE SHEET AND INDEX
2	LEGENDS AND ABBREVIATIONS
3-6	EXISTING CONDITIONS
7 - 10	CONSTRUCTION PLANS
11-13	DRAINAGE PLANS
14-16	LANDSCAPE PLANS
17	CONSTRUCTION DETAILS
18-30	BRIDGE PLANS

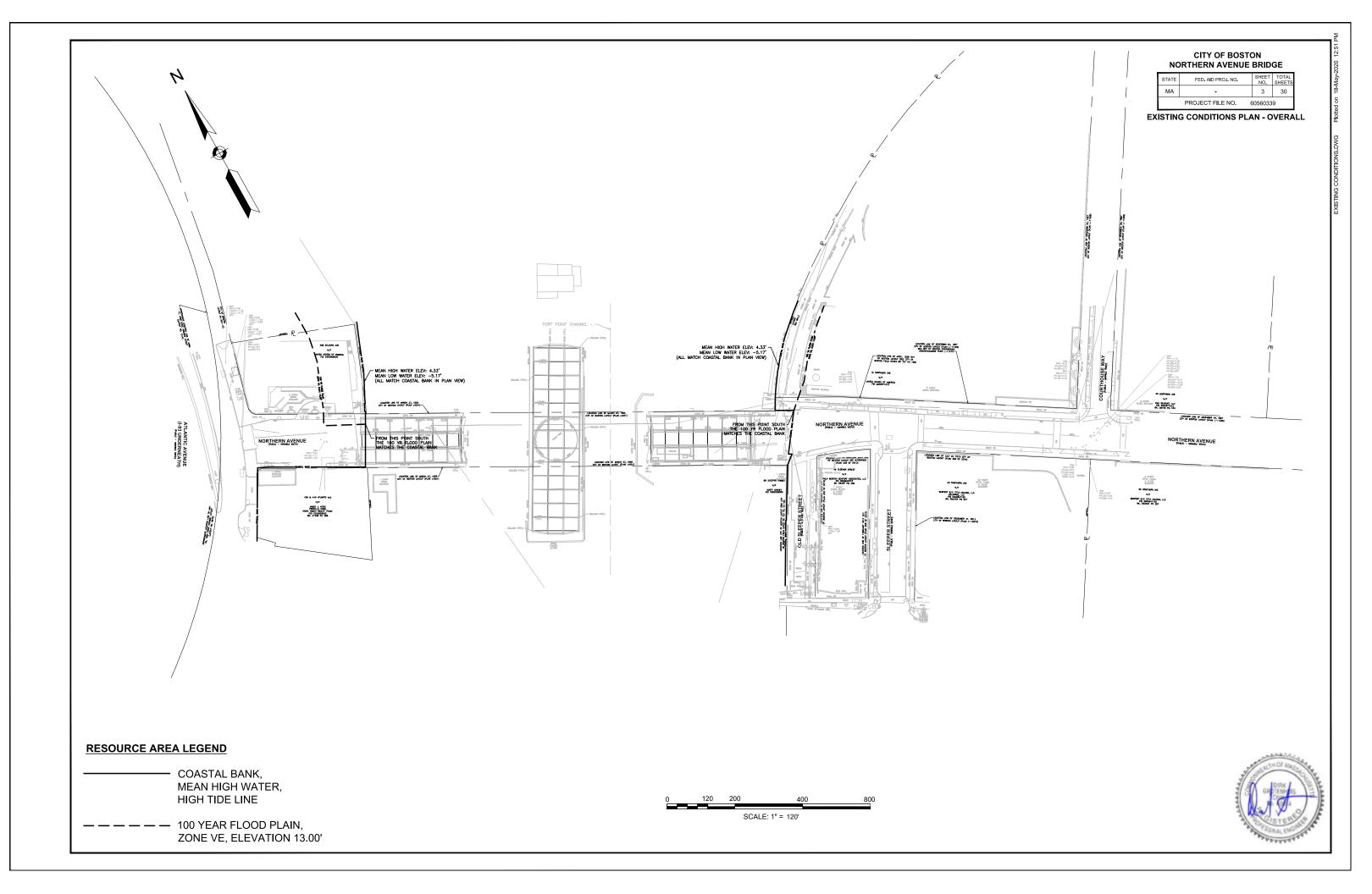
INDEX

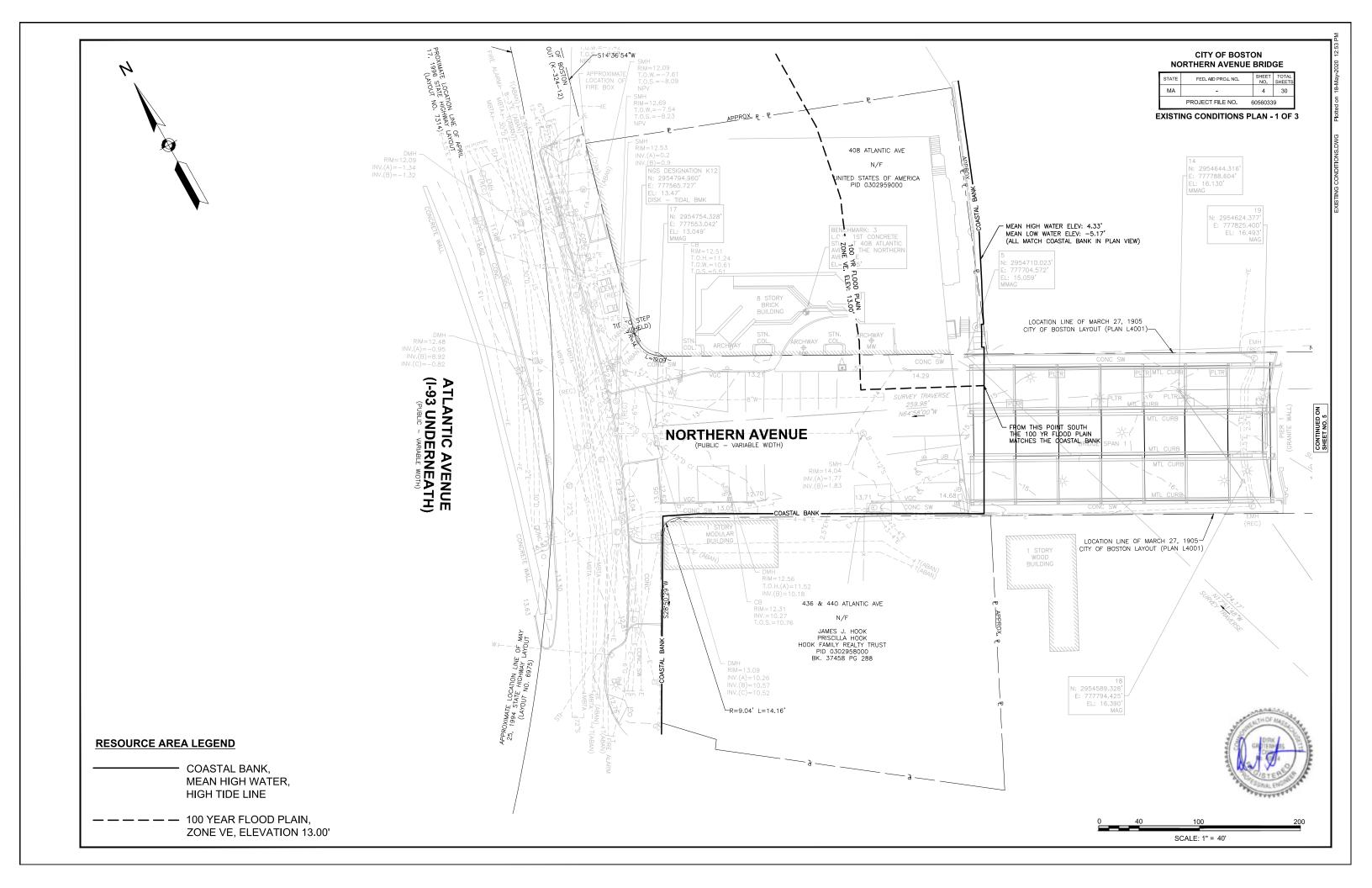


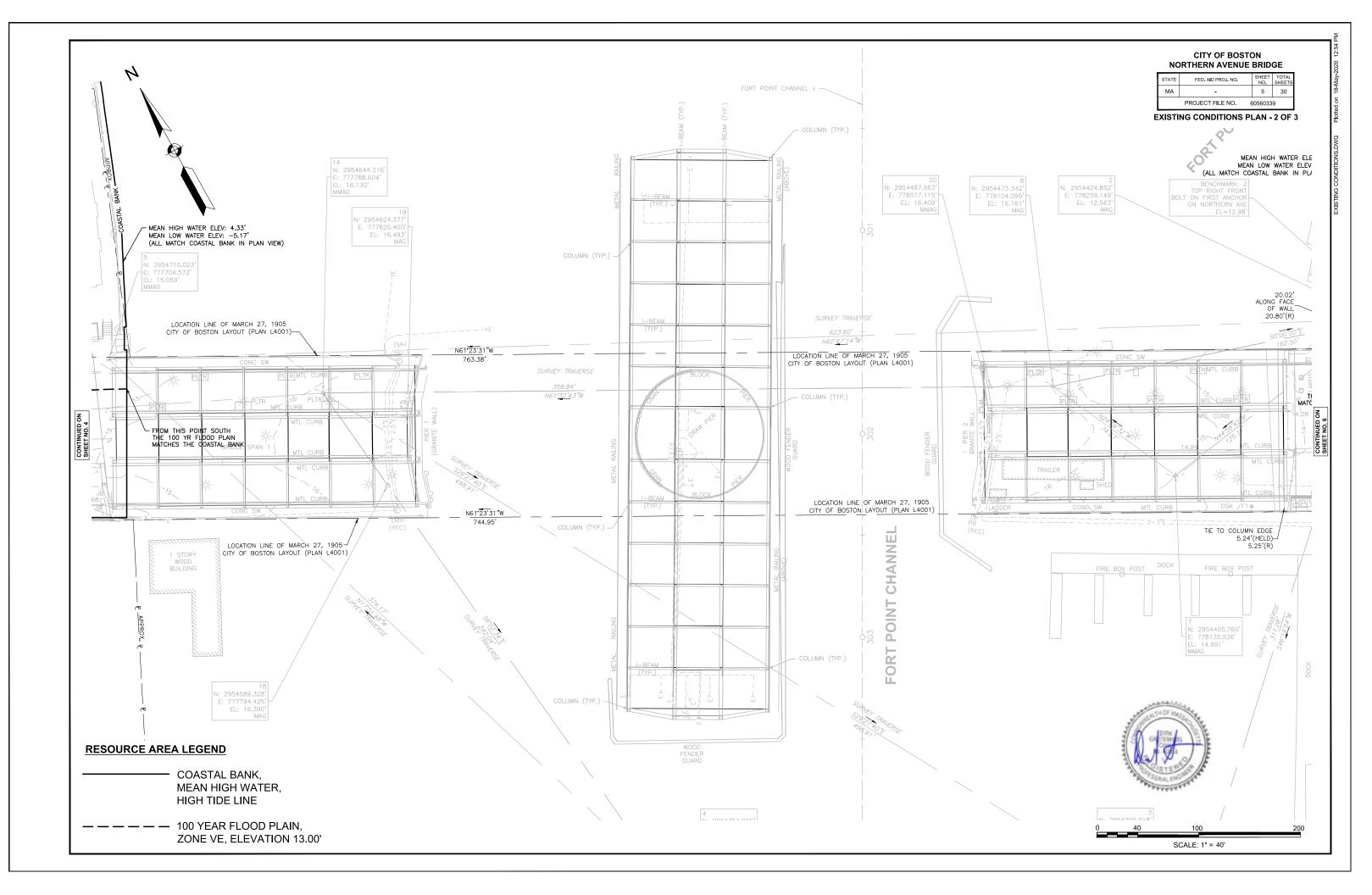


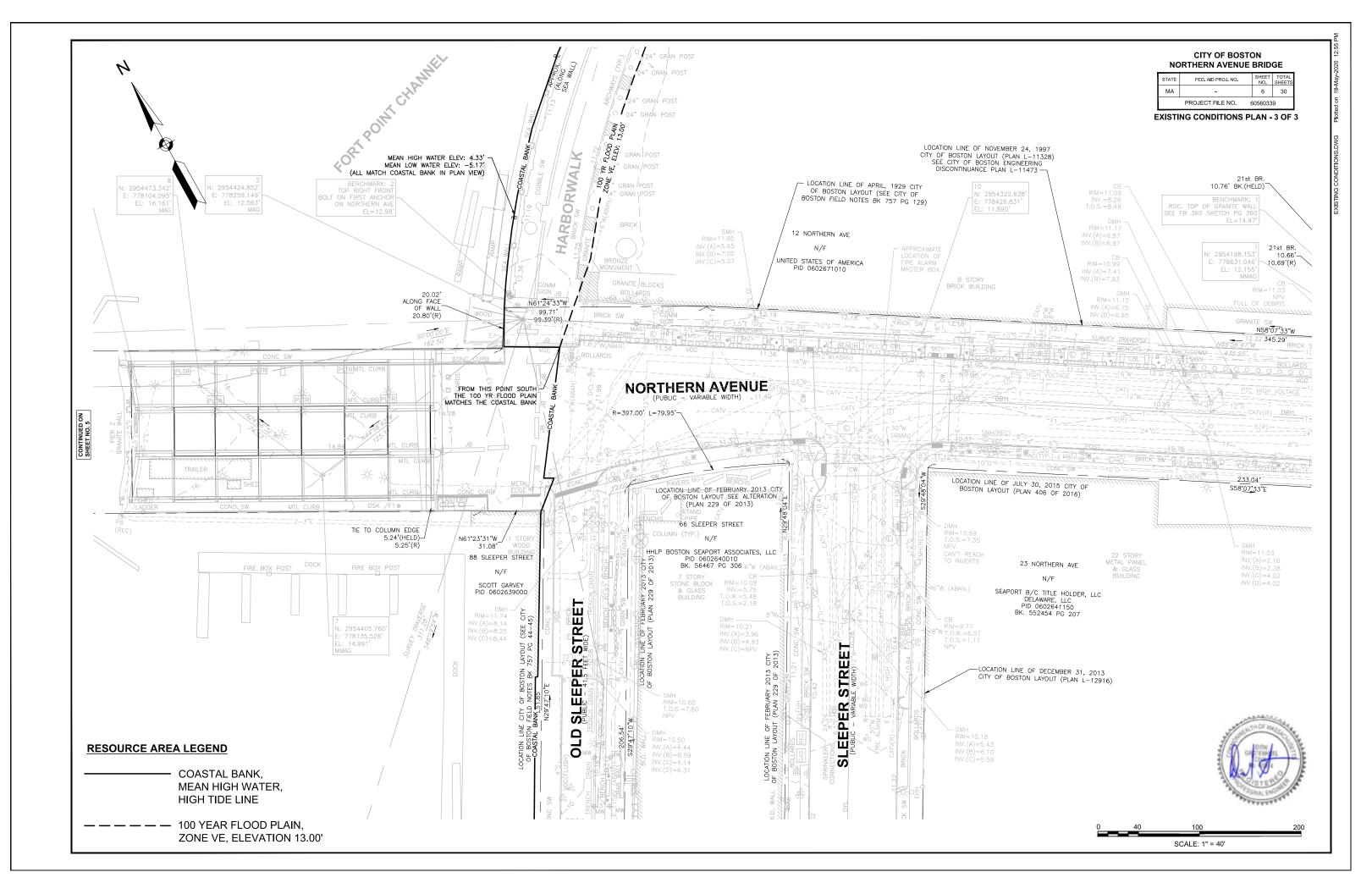
EXISTING	PROPOSED	DESCRIPTION	TRAFFIC SYMBOLS			GENERAL	
□ JB	JB	JERSEY BARRIER	EXISTING	PROPOSED	DESCRIPTION	AADT	ANNUAL AVERAGE DAILY TRA
∎⊕∰ Св	🗐 📻 СВ	CATCH BASIN	<i>Ø</i> 1	Ø1	CONTROLLER PHASE ACTUATED	ABAN	ABANDON
		CATCH BASIN CURB INLET	501			ADJ	ADJUST
		FLAG POLE	ŏ	000	TRAFFIC SIGNAL HEAD (SIZE AS NOTED)	APPROX. A.C.	APPROXIMATE ASPHALT CONCRETE
©G GP □ MB	CG GP □ MB	GAS PUMP MAIL BOX				ACCM PIPE	ASPHALT COATED CORRUGA
		POST SQUARE			WIRE LOOP DETECTOR (6' x 6' TYP UNLESS OTHERWISE SPECIFIED)	BIT.	BITUMINOUS
0	0	POST CIRCULAR	22	T	VIDEO DETECTION CAMERA	BC	BOTTOM OF CURB
⊕ WELL	WELL	WELL		M	MICROWAVE DETECTOR	BD. BL	BOUND BASELINE
□ EHH	□ EHH		\oplus	9	PEDESTRIAN PUSH BUTTON, SIGN (DIRECTIONAL ARROW AS SHOWN) AND SADDLE	BLDG	BUILDING
O O GG	0 0 GG	FENCE GATE POST GAS GATE	*	*	EMERGENCY PREEMPTION CONFIRMATION STROBE LIGHT	BM	BENCHMARK
⊕ BHL #	BHL #	BORING HOLE	,			BO	BY OTHERS
ф MW "#	- ∲ MW #	MONITORING WELL	<		VEHICULAR SIGNAL HEAD	BOS	BOTTOM OF SLOPE
🖬 TP #	TP #	TEST PIT	44	**	VEHICULAR SIGNAL HEAD, OPTICALLY PROGRAMMED	BR. CB	BRIDGE CATCH BASIN
ф. М	ф У	HYDRANT	4		FLASHING BEACON	CBCI	CATCH BASIN WITH CURB INL
☆ CO.BD.	*	LIGHT POLE COUNTY BOUND	□□		PEDESTRIAN SIGNAL HEAD, (TYPE AS NOTED OR AS SPECIFIED)	CC	CEMENT CONCRETE
Ο Δ		GPS POINT	X RRSG	RRSG	RAILROAD SIGNAL	CCM	CEMENT CONCRETE MASON
©	©	CABLE MANHOLE		•	SIGNAL POST AND BASE (ALPHA-NUMERIC DESIGNATION NOTED)	CEM CI	CEMENT CURB INLET
D	•	DRAINAGE MANHOLE	1			CIP	CAST IRON PIPE
E	(E)		0	• <u>20'</u> •	MAST ARM, SHAFT AND BASE (ARM LENGTH AS NOTED)	CLF	CHAIN LINK FENCE
© (M)	6 8	GAS MANHOLE MISC MANHOLE	\bigcirc		HIGH MAST POLE OR TOWER	CL	CENTERLINE
(S)	() ()	SEWER MANHOLE		0	SIGN AND POST	CMP	CORRUGATED METAL PIPE
1	Ō	TELEPHONE MANHOLE	00	00	SIGN AND POST (2 POSTS)	CSP CO.	CORRUGATED STEEL PIPE COUNTY
(W)	۲	WATER MANHOLE		₩ ²⁰ ●	MAST ARM WITH LUMINAIRE	CONC	CONCRETE
MHB	MHB	MASSACHUSETTS HIGHWAY BOUND		·术		CONT	CONTINUOUS
MON SB		MONUMENT STONE BOUND			OPTICAL PRE-EMPTION DETECTOR	CONST	CONSTRUCTION
■ TB		TOWN OR CITY BOUND		X	CONTROL CABINET, GROUND MOUNTED	CR GR	CROWN GRADE
Δ		TRAVERSE OR TRIANGULATION STATION	Ś		CONTROL CABINET, POLE MOUNTED	DHV DI	DESIGN HOURLY VOLUME DROP INLET
	- TPL or GUY			X∎	FLASHING BEACON CONTROL AND METER PEDESTAL	DIA	DIAMETER
• HTP		TRANSMISSION POLE	\boxtimes	X	LOAD CENTER ASSEMBLY	DIP	DUCTILE IRON PIPE
& UFB ∽ UPDL	-& UFB -∲- UPDL	UTILITY POLE W/ FIREBOX UTILITY POLE WITH DOUBLE LIGHT			PULL BOX 12"x12" (OR AS NOTED)	DW	STEADY DON'T WALK - PORTL
& ULT	-y- 0FDL -&- ULT	UTILITY POLE W / 1 LIGHT				DWY ELEV (or EL.)	DRIVEWAY ELEVATION
- UPL	UPL	UTILITY POLE			ELECTRIC HANDHOLE 12"x24" (OR AS NOTED)	EMB	EMBANKMENT
0		BUSH			= TRAFFIC SIGNAL CONDUIT	EOP	EDGE OF PAVEMENT
ZE & TYPE		TREE				EXIST (or EX)	
0		STUMP SWAMP / MARSH				EXC	EXCAVATION
• WG	• WG	WATER GATE				F&C F&G	FRAME AND COVER FRAME AND GRATE
• PM	• PM	PARKING METER				FDN.	FOUNDATION
		- OVERHEAD CABLE/WIRE				FLDSTN	FIELDSTONE
99		= CURBING – CONTOURS (ON-THE-GROUND SURVEY DATA)				GAR	GARAGE
		– CONTOURS (ON-THE-GROUND SURVET DATA) – CONTOURS (PHOTOGRAMMETRIC DATA)				GD GG	GROUND GAS GATE
		– UNDERGROUND DRAIN PIPE (DOUBLE LINE 24 INCH AND OVER)	PAVEMENT MARKIN			GI	GUTTER INLET
		- UNDERGROUND ELECTRIC DUCT (DOUBLE LINE 24 INCH AND OVER)	PAVEMENT MARKIN	GS ST MIDULS		GIP	GALVANIZED IRON PIPE
		- UNDERGROUND GAS MAIN (DOUBLE LINE 24 INCH AND OVER)	EXISTING	PROPOSED	DESCRIPTION	GRAN	GRANITE
		 UNDERGROUND SEWER MAIN (DOUBLE LINE 24 INCH AND OVER) UNDERGROUND TELEPHONE DUCT (DOUBLE LINE 24 INCH AND OVER) 	47	4 1	PAVEMENT ARROW - WHITE	GRAV	GRAVEL
		– UNDERGROUND VELEF HONE BOOT (BOOBLE LINE 24 INCH AND OVER)	ONLY	ONLY	LEGEND "ONLY" - WHITE	GRD HDW	GUARD HEADWALL
000000000		BALANCED STONE WALL	UNLI	UNLI SL		HMA	HOT MIX ASPHALT
		- GUARD RAIL - STEEL POSTS			STOP LINE	HOR	HORIZONTAL
		- GUARD RAIL - WOOD POSTS		cw	CROSSWALK	HYD	HYDRANT
		GUARD RAIL - DOUBLE FACE - STEEL POSTS		SWL	SOLID WHITE LINE	INV	INVERT
×	x	– GUARD RAIL - DOUBLE FACE - WOOD POSTS – CHAIN LINK OR METAL FENCE		SYL	SOLID YELLOW LINE	JCT L	JUNCTION LENGTH OF CURVE
	o	- WOOD FENCE		BWL	BROKEN WHITE LINE	LB	LEACH BASIN
		SEDIMENT CONTROL BARRIER				LP	LIGHT POLE
·······.				BYL		LT	LEFT
-		– SAWCUT LINE – TOP OR BOTTOM OF SLOPE		<u>DWL</u>	DOTTED WHITE LINE	MAX MB	MAXIMUM MAILBOX
-		– TOP OR BOTTOM OF SLOPE – LIMIT OF EDGE OF PAVEMENT OR COLD PLANE AND OVERLAY		<u>DYL</u>	DOTTED YELLOW LINE	MH	MANHOLE
		BANK OF RIVER OR STREAM		DWLEx	DOTTED WHITE LINE EXTENSION	мнв	MASSACHUSETTS HIGHWAY
		BORDER OF WETLAND		DYLEx	DOTTED YELLOW LINE EXTENSION	MIN	MINIMUM
		100 FT WETLAND BUFFER		DBWL	DOUBLE WHITE LINE	NIC	NOT IN CONTRACT
·		200 FT RIVERFRONT BUFFER				NO. PC	
		– STATE HIGHWAY LAYOUT – TOWN OR CITY LAYOUT		DBYL	DOUBLE YELLOW LINE	PCC	POINT OF CURVATURE POINT OF COMPOUND CURVA
		- COUNTY LAYOUT				P.G.L.	PROFILE GRADE LINE
		- RAILROAD SIDELINE				PI	POINT OF INTERSECTION
		TOWN OR CITY BOUNDARY LINE				POC	POINT ON CURVE
		PROPERTY LINE OR APPROXIMATE PROPERTY LINE				POT	POINT ON TANGENT
		- EASEMENT				PRC PROJ	POINT OF REVERSE CURVATI PROJECT
·						PROP	PROPOSED
· •						PSB	
· •						FOD	PLANTABLE SOIL BORROW
						PT	POINT OF TANGENCY
						PT PVC	POINT OF TANGENCY POINT OF VERTICAL CURVAT
						PT PVC PVI	POINT OF TANGENCY POINT OF VERTICAL CURVAT POINT OF VERTICAL INTERSE
						PT PVC	POINT OF TANGENCY POINT OF VERTICAL CURVAT

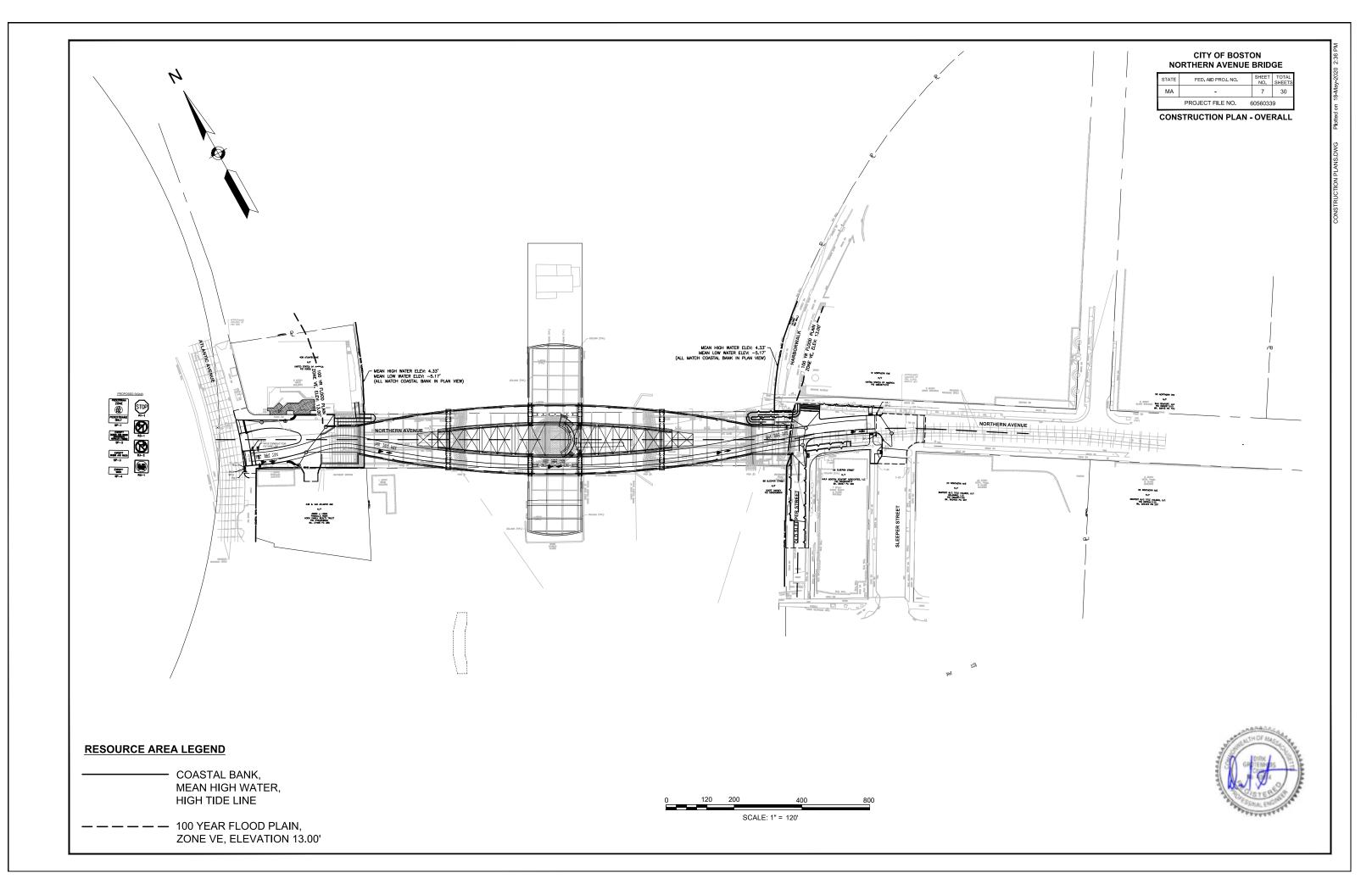
			NOF	CITY OF			GE
Y TRAFFIC			STATE	FED. AID PROJ		SHEET NO.	TOTAL SHEETS
			MA	- PROJECT FILE	NO. 605	2 60339	30
RUGATED METAL PIPE			LEGE	NDS AND A	BBRI	EVIAT	ONS
	ABBREVIATI						_
	GENERAL						
	R R&D	RADIUS C REMOVE					
	RCP			CRETE PIPE			
	RD	ROAD					
3 INLET	RDWY	ROADWAY	Y				
ONDY	REM	REMOVE					
ONRY	RET RET WALL	RETAIN RETAININ	G WALL				
	ROW	RIGHT OF					
	RR	RAILROAD					
	R&R	REMOVE					
	R&S	REMOVE	AND STA	UK			
È	RT SB	RIGHT STONE BO	סאטכ				
E	SHLD	SHOULDE					
	SMH	SEWER M					
	ST	STREET					
	STA	STATION					
_	SSD SHLO			DISTANCE AYOUT LINE			
Ξ	SHLU SW	SIDEWALI		ATOUT LINE			
	Т			CE OF CURVE	/TRUCI	< %	
	TAN	TANGENT					
RTLAND ORANGE	TEMP	TEMPORA					
	TC	TOP OF C					
	TOS TYP	TOP OF S TYPICAL	LOPE				
	UP	UTILITY P	OLE				
	VAR	VARIES					
	VERT	VERTICAL	-				
	VC	VERTICAL					
	WCR	WHEEL C		ΛP			
	WG WIP	WATER G WROUGH		IDE			
	WM			TER MAIN			
	X-SECT	CROSS SI					
		GNAL ABBRE	VIATION	5			
	CAB	CABINET					
	CCVE DW	CLOSED (STEADY I		/IDEO EQUIPI DHAND	vi⊏INİ		
	FDW	FLASHING					
	FR	FLASHING					
	FRL			FT ARROW			
	FRR			GHT ARROW			
	FY FYL			AR YELLOW V LEFT ARRO	N		
	FYL FYR			V LEFT ARROV			
	G	STEADY (
	GL			EFT ARROW			
	GR			IGHT ARROW	_		
AY BOUND	GSL			LASH LEFT AF		,	
	GSR GV			LASH RIGHT A ERTICAL ARR			
	OL	OVERLAP					
	PED	PEDESTR					
RVATURE	PTZ	PAN, TILT	, ZOOM				
	R	STEADY (
	RL	STEADY F					
	RR TR SIG	TRAFFIC		IT ARROW			
ATURE	TSC	TRAFFIC		ONDUIT		-00	مدهم
, TONE	W	STEADY \				200	AOFMAN
	Y			R YELLOW	2	MINER	-
v	YL	STEADY	YELLOW	_EFT ARROW	Dun	GR	DIRK
VATURE					al o		CINCOL.
RSECTION					4	Na/	y
GENCY					A.	AD.CI	STER
					4	FESS	NALENG
						AAAA	****

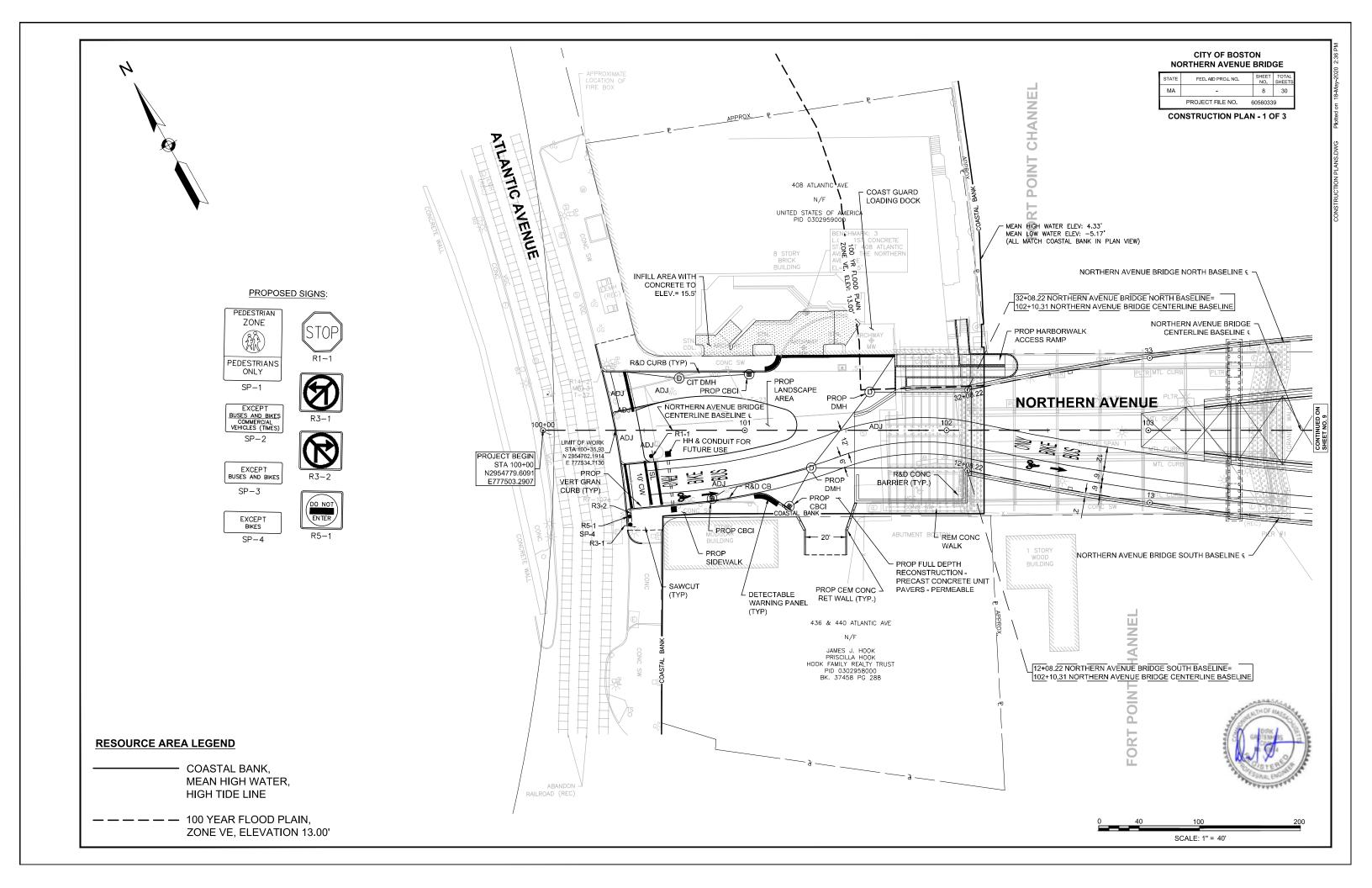


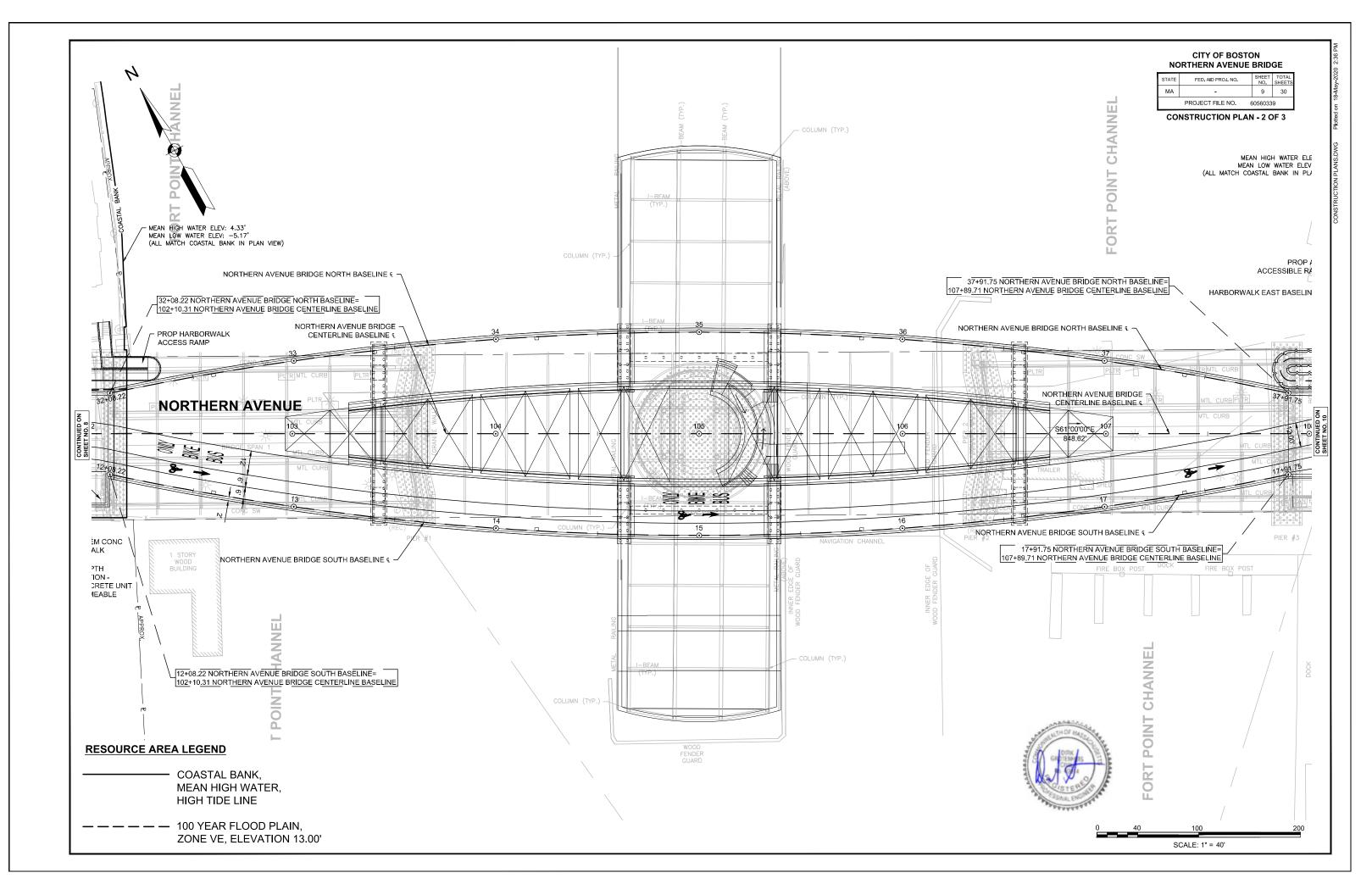


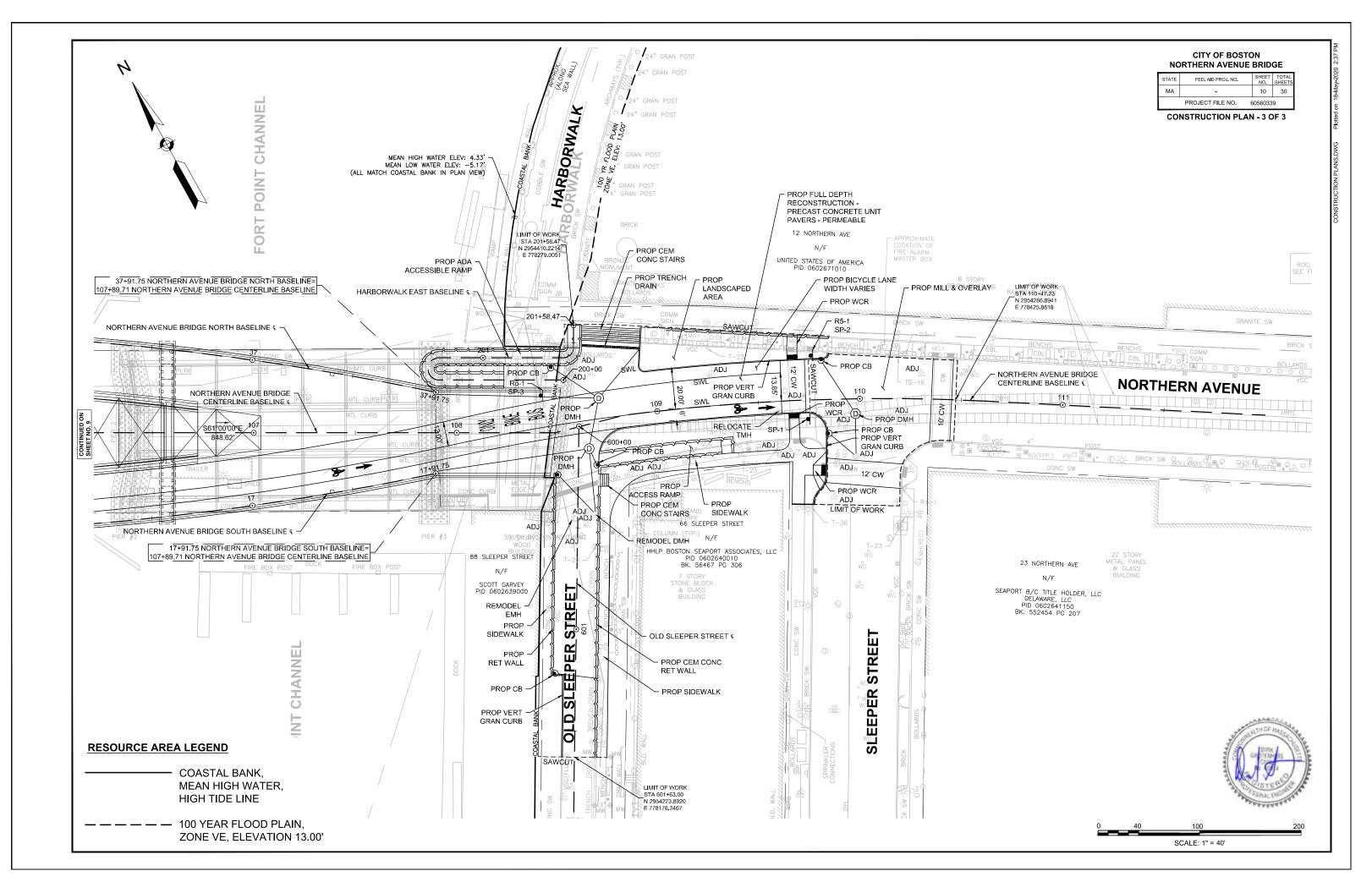


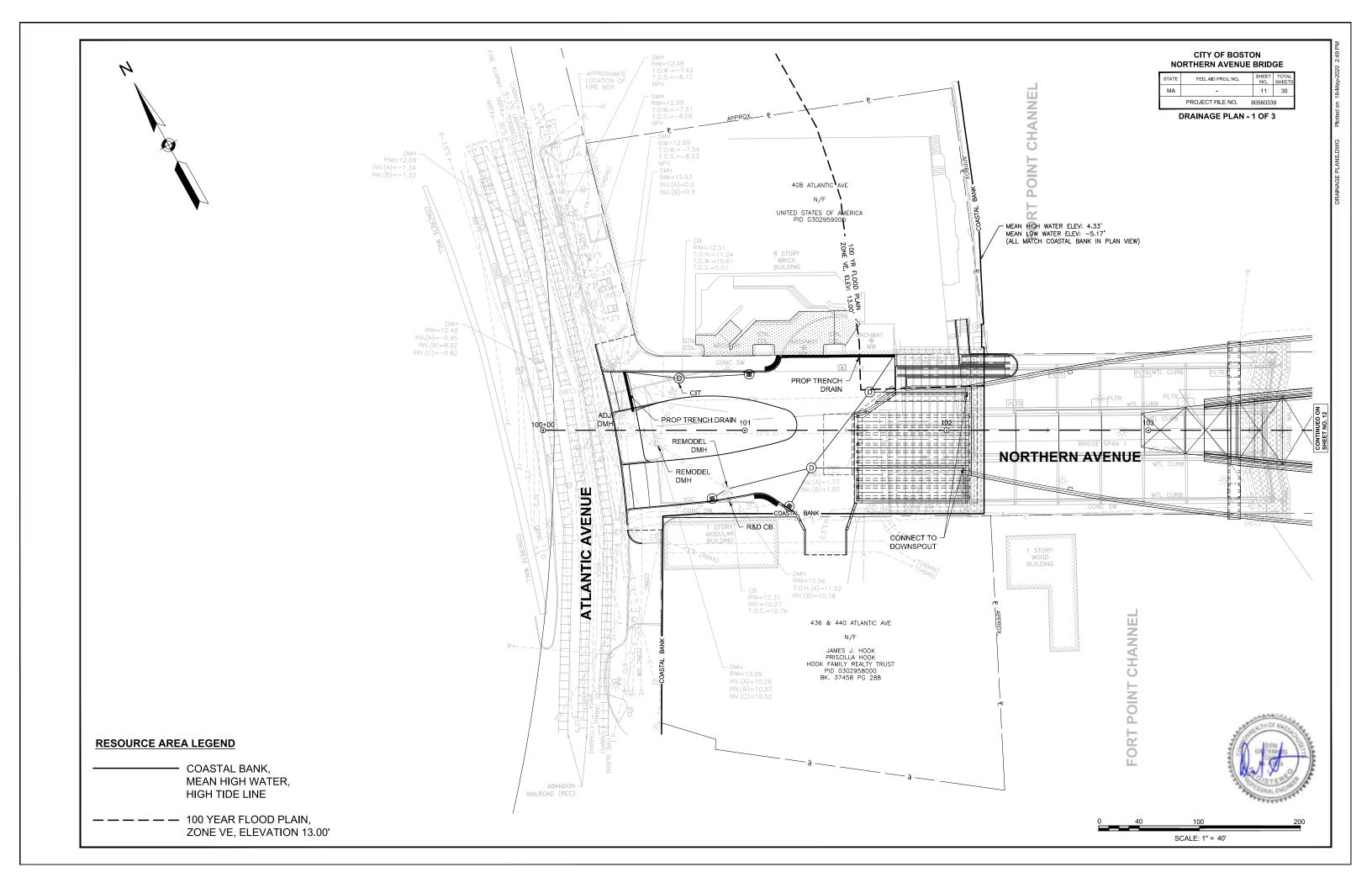


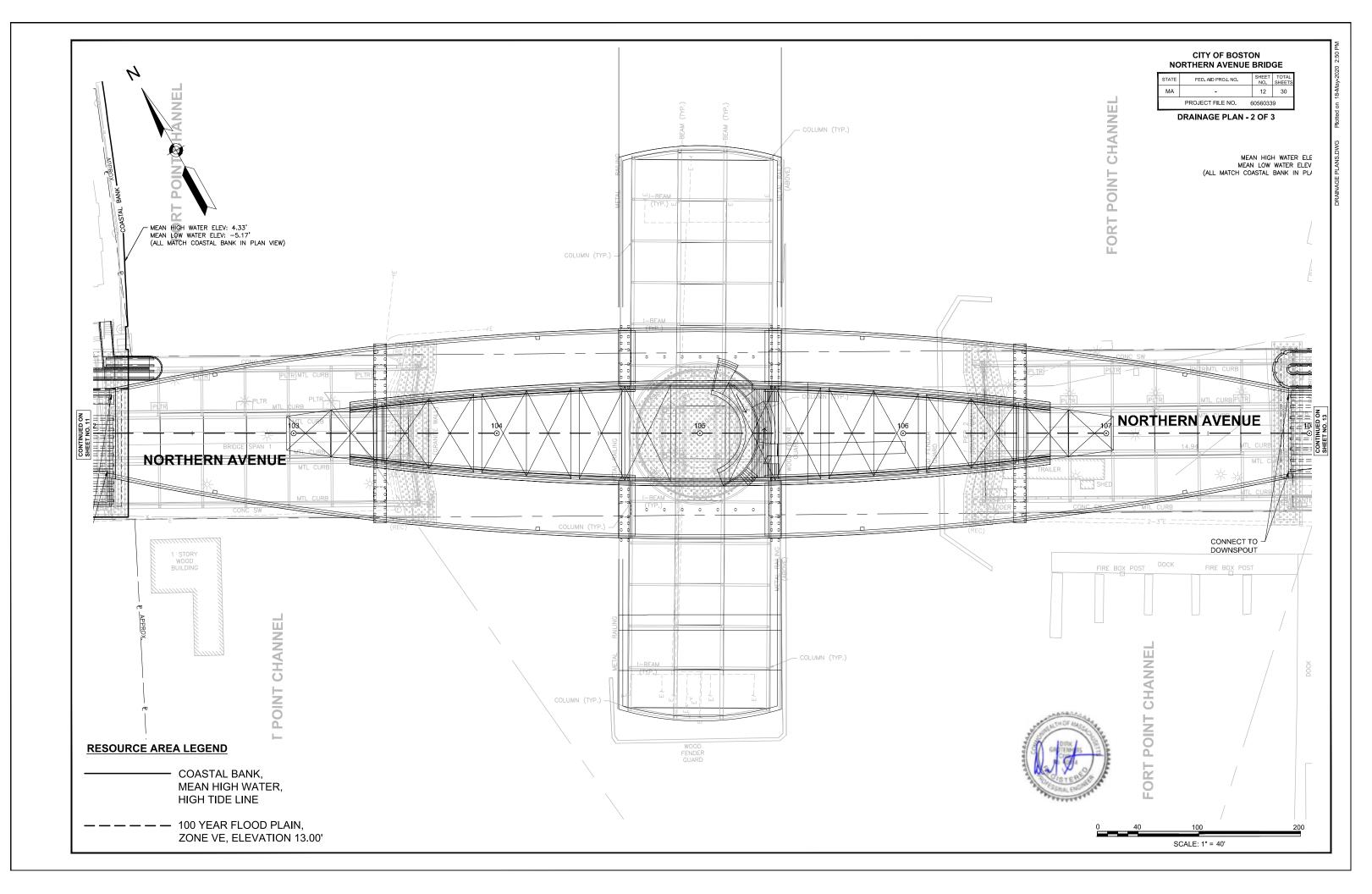


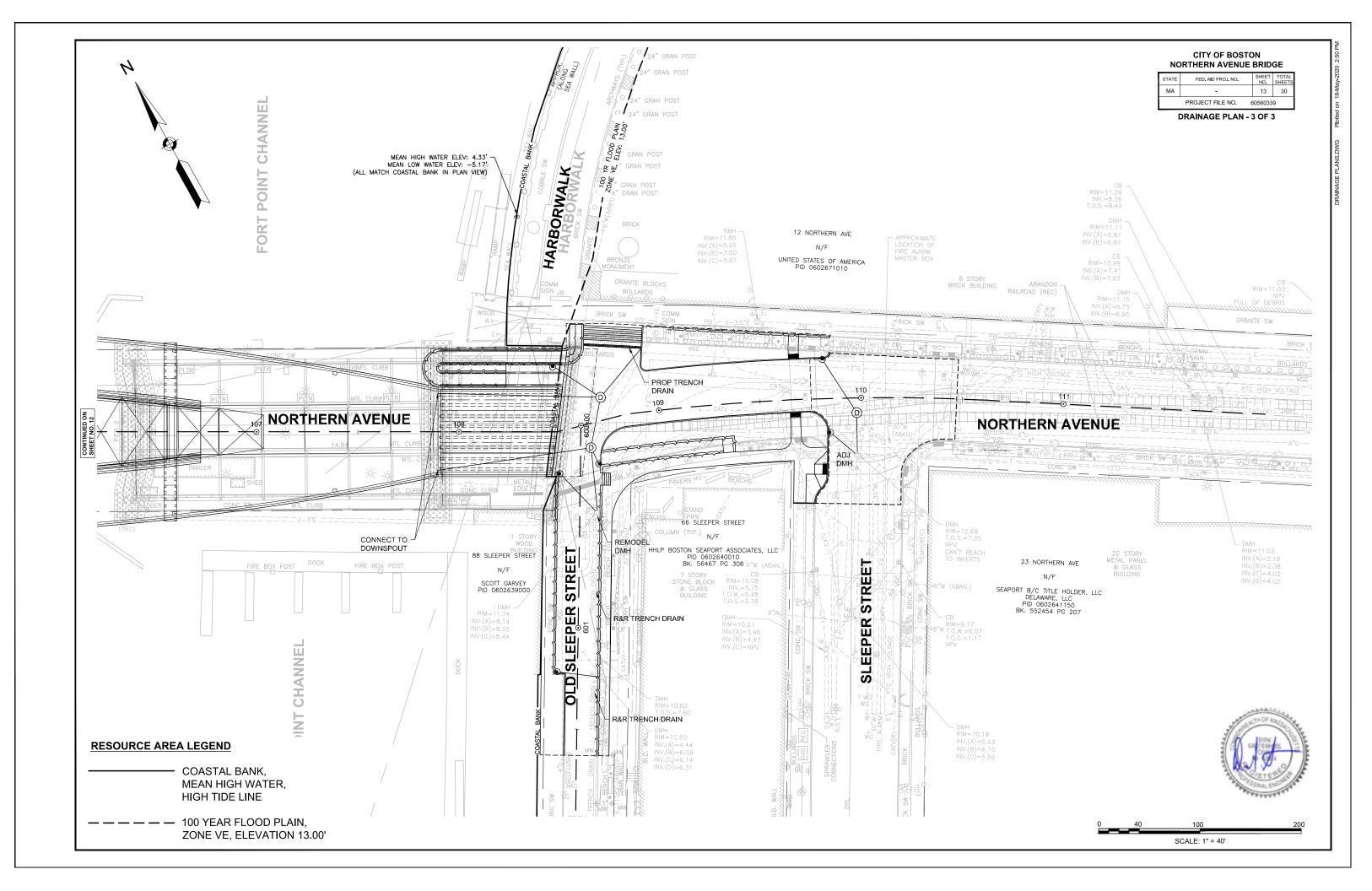


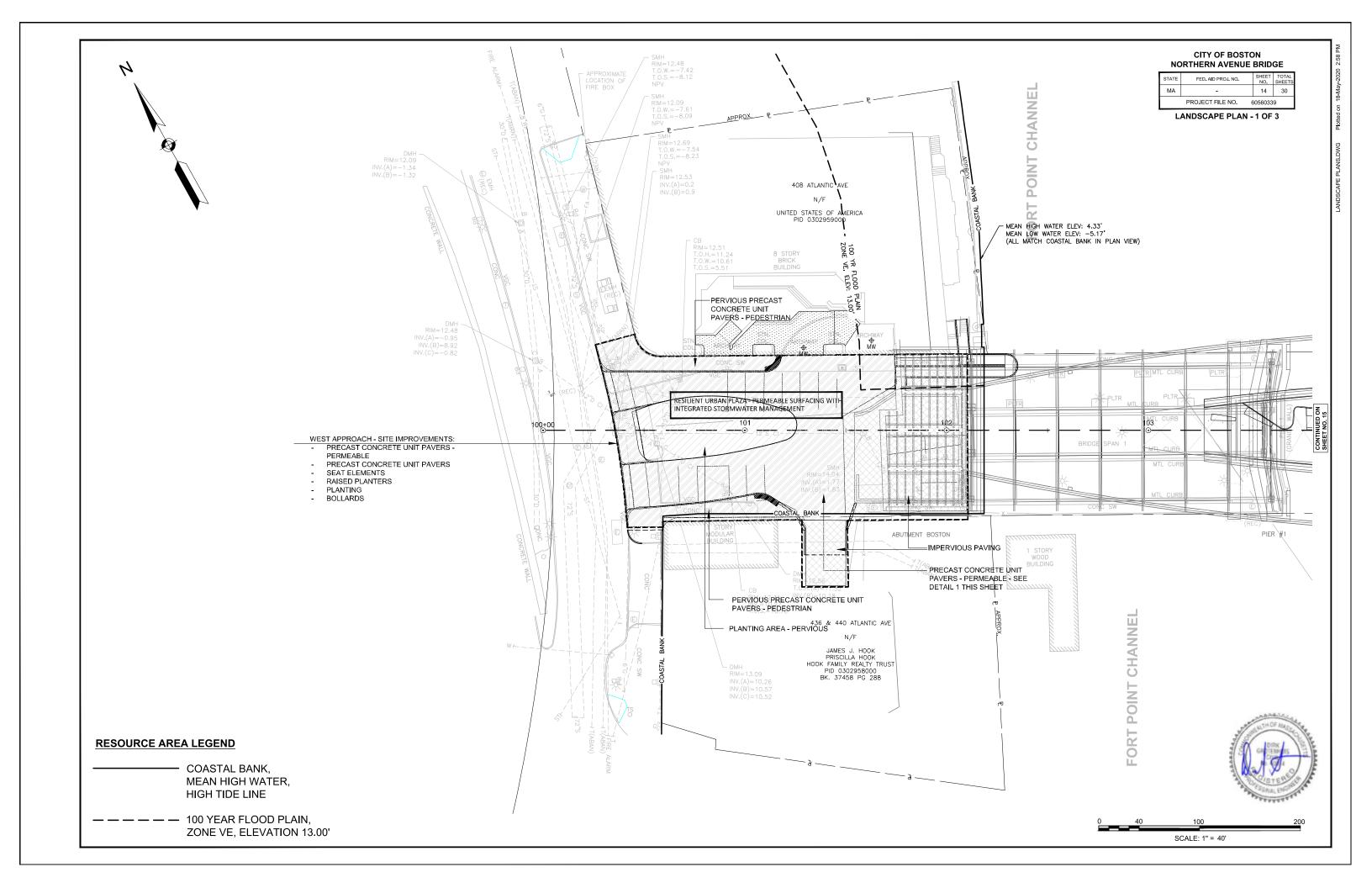


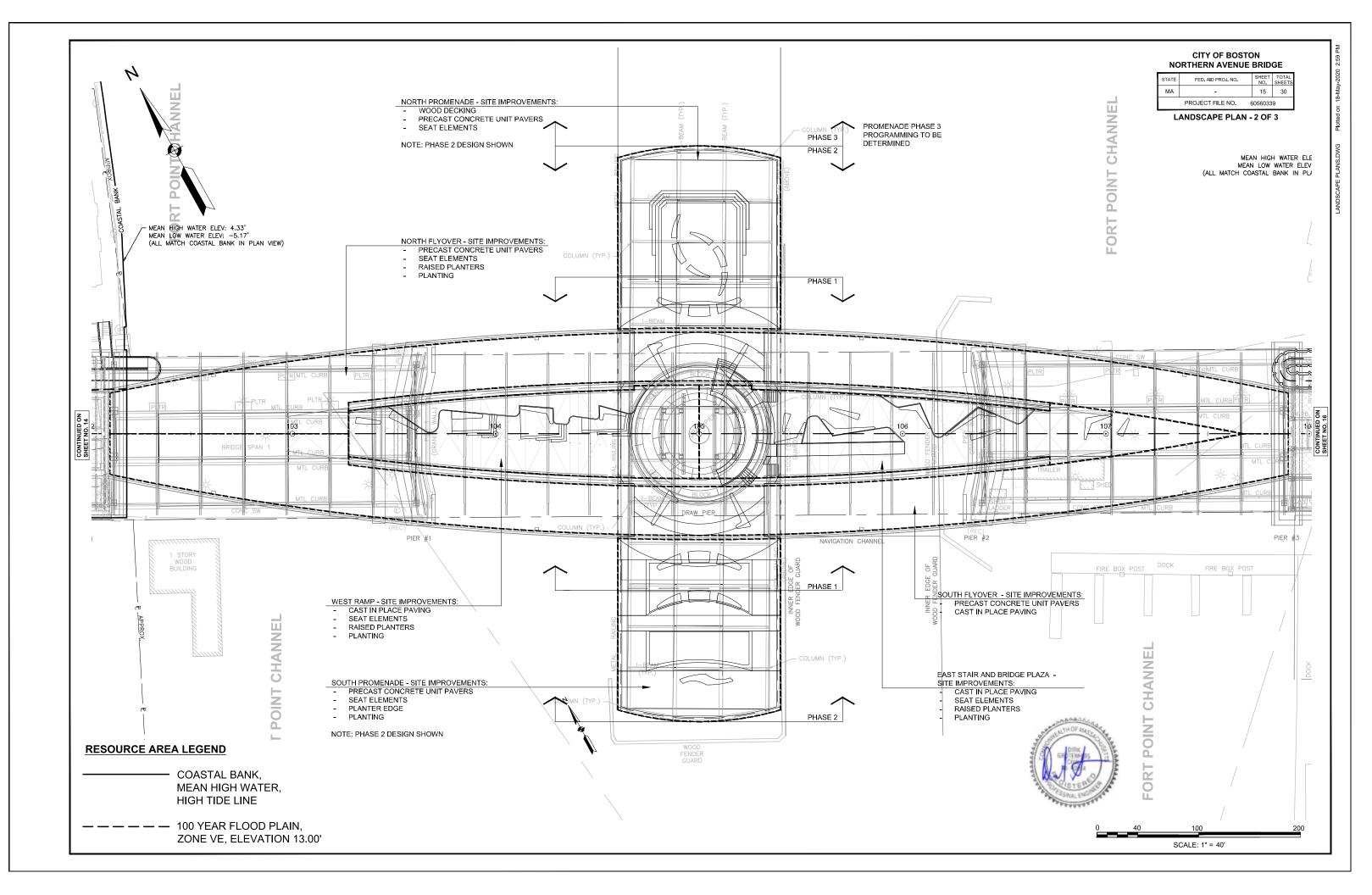


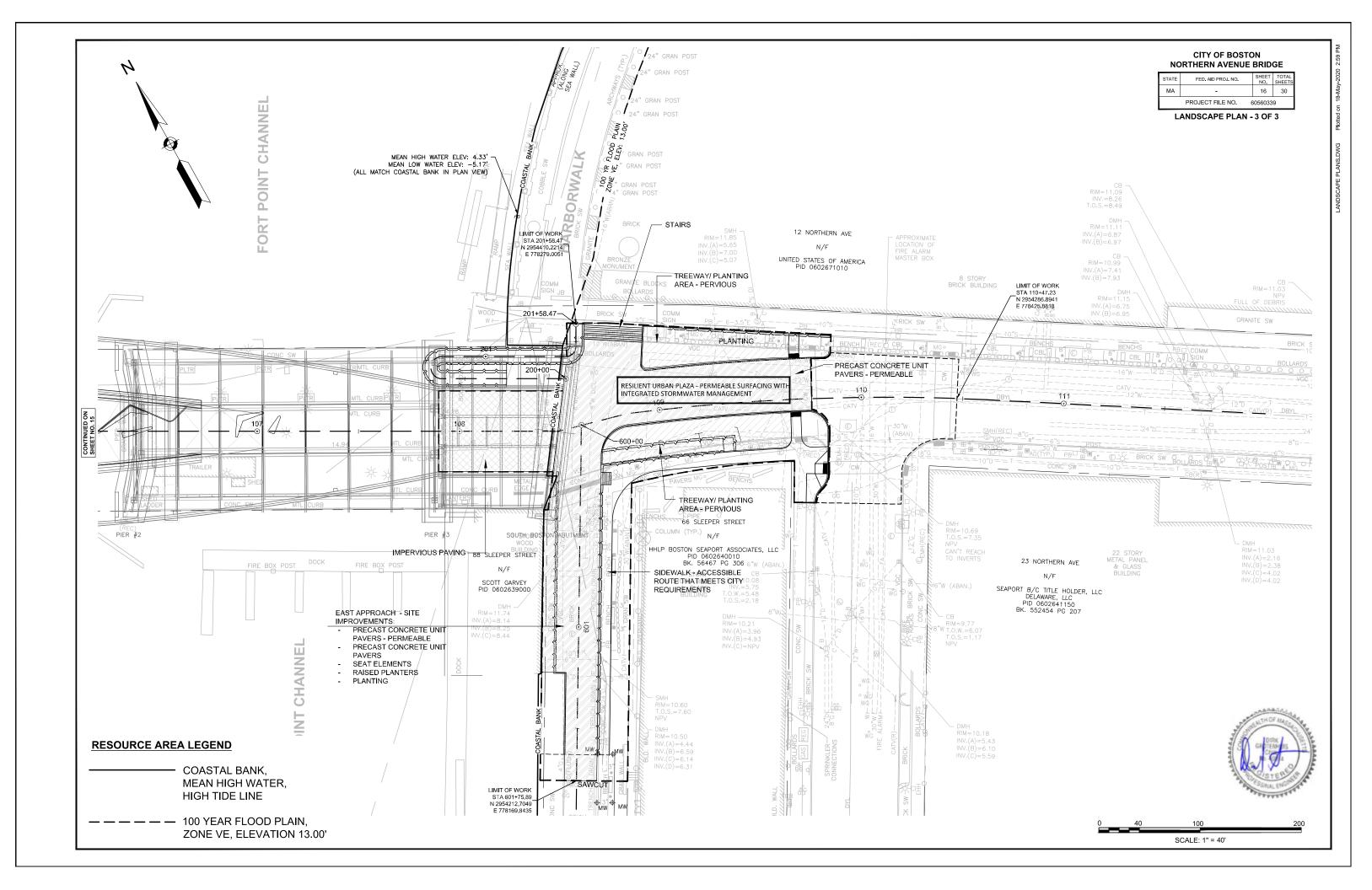


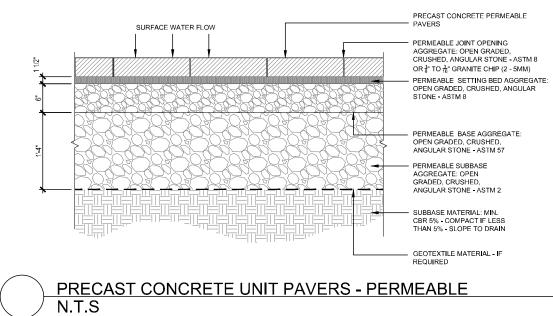




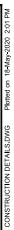








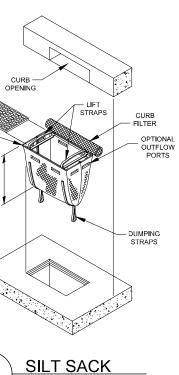




CITY OF BOSTON NORTHERN AVENUE BRIDGE

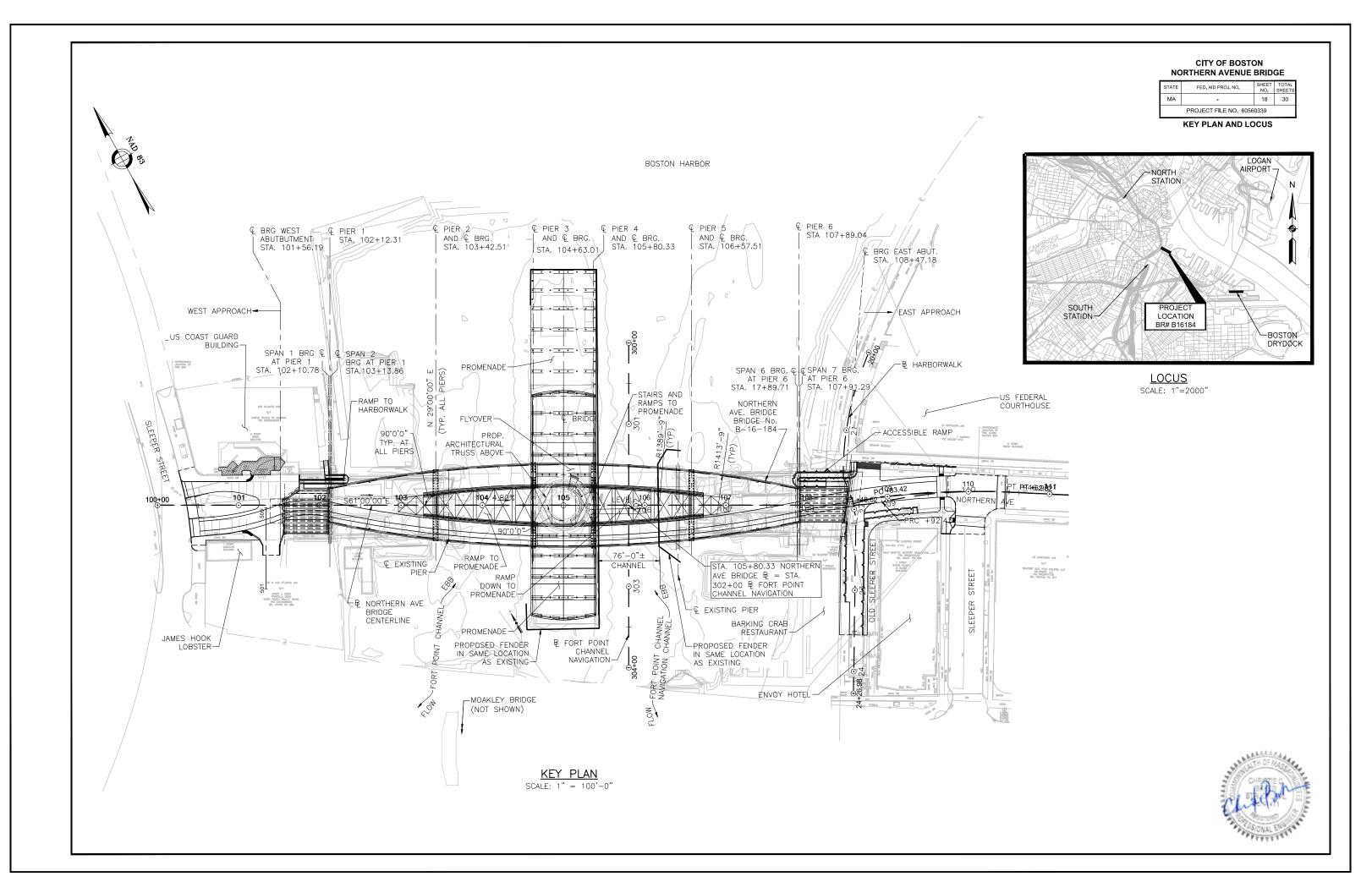
STATE	FED. AID PROJ. NO.	SHEET NO.	TOTAL SHEETS
MA	-	17	30
PROJECT FILE NO.		6056033	9

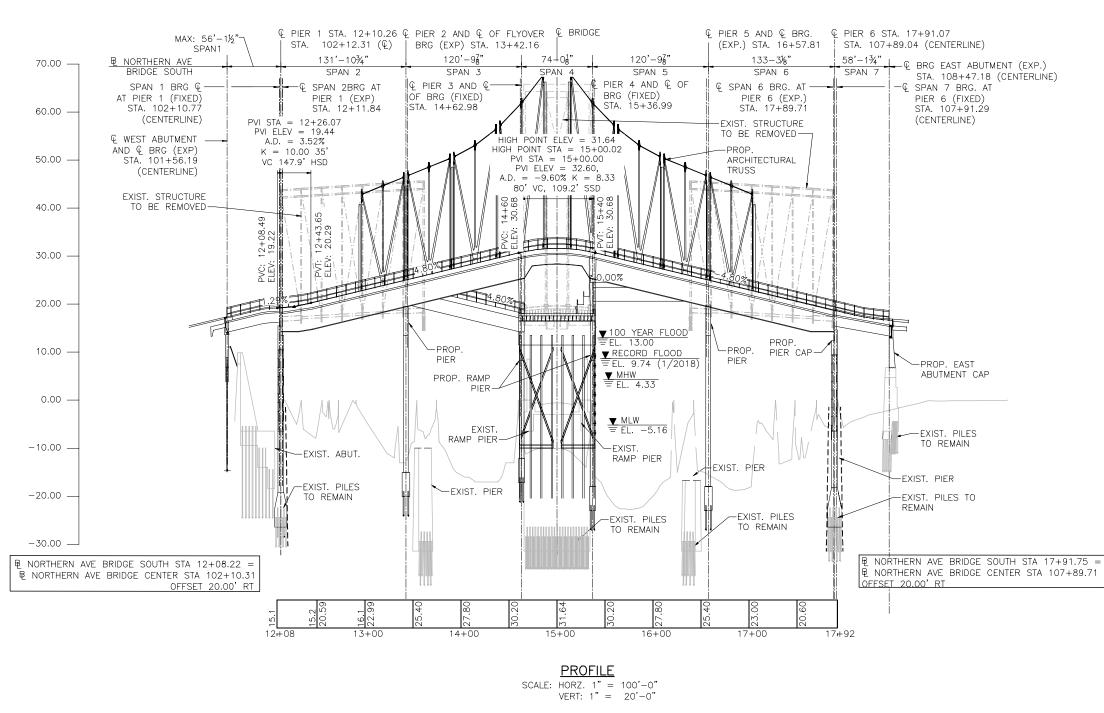
CONSTRUCTION DETAILS



N.T.S





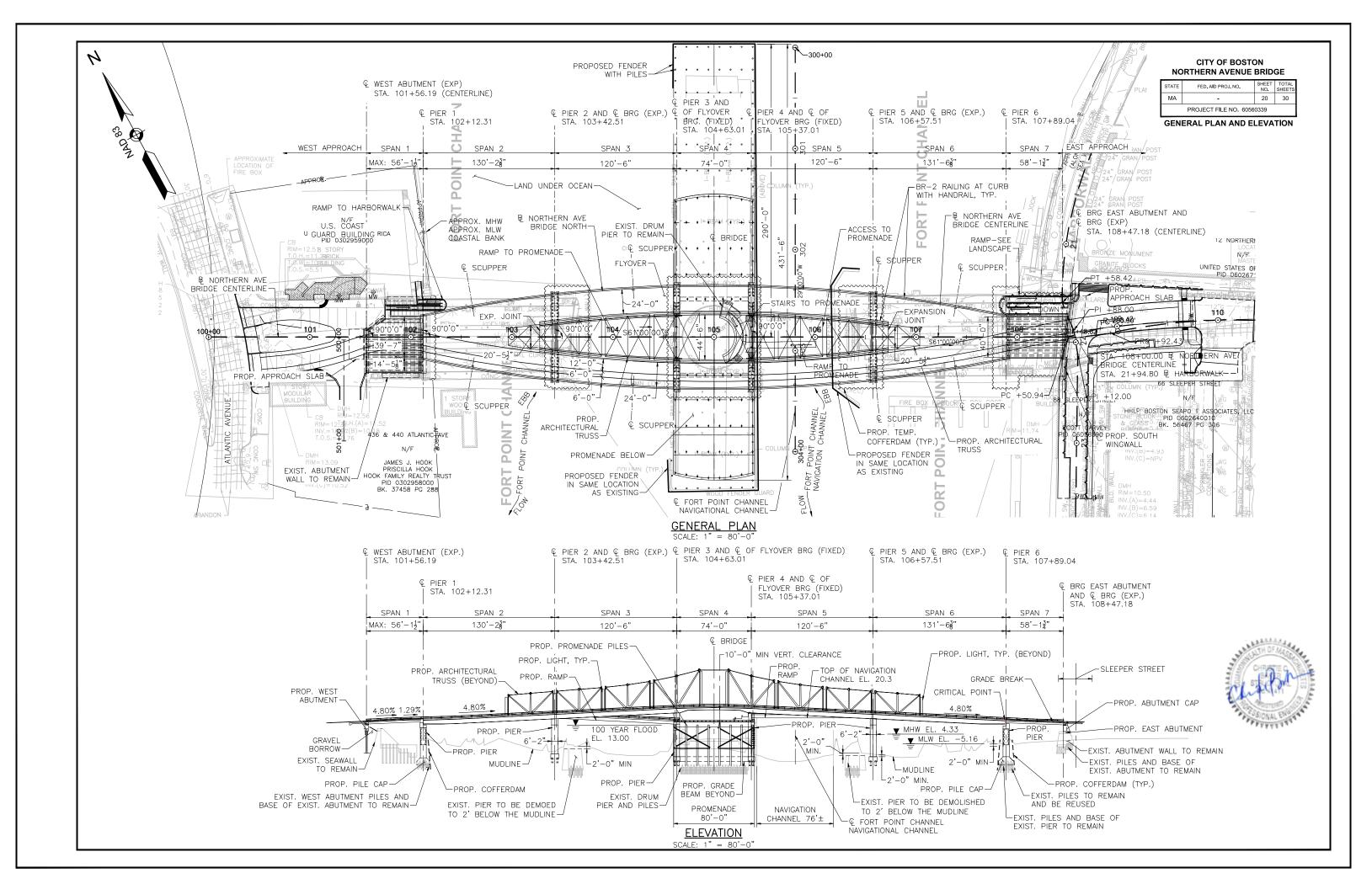


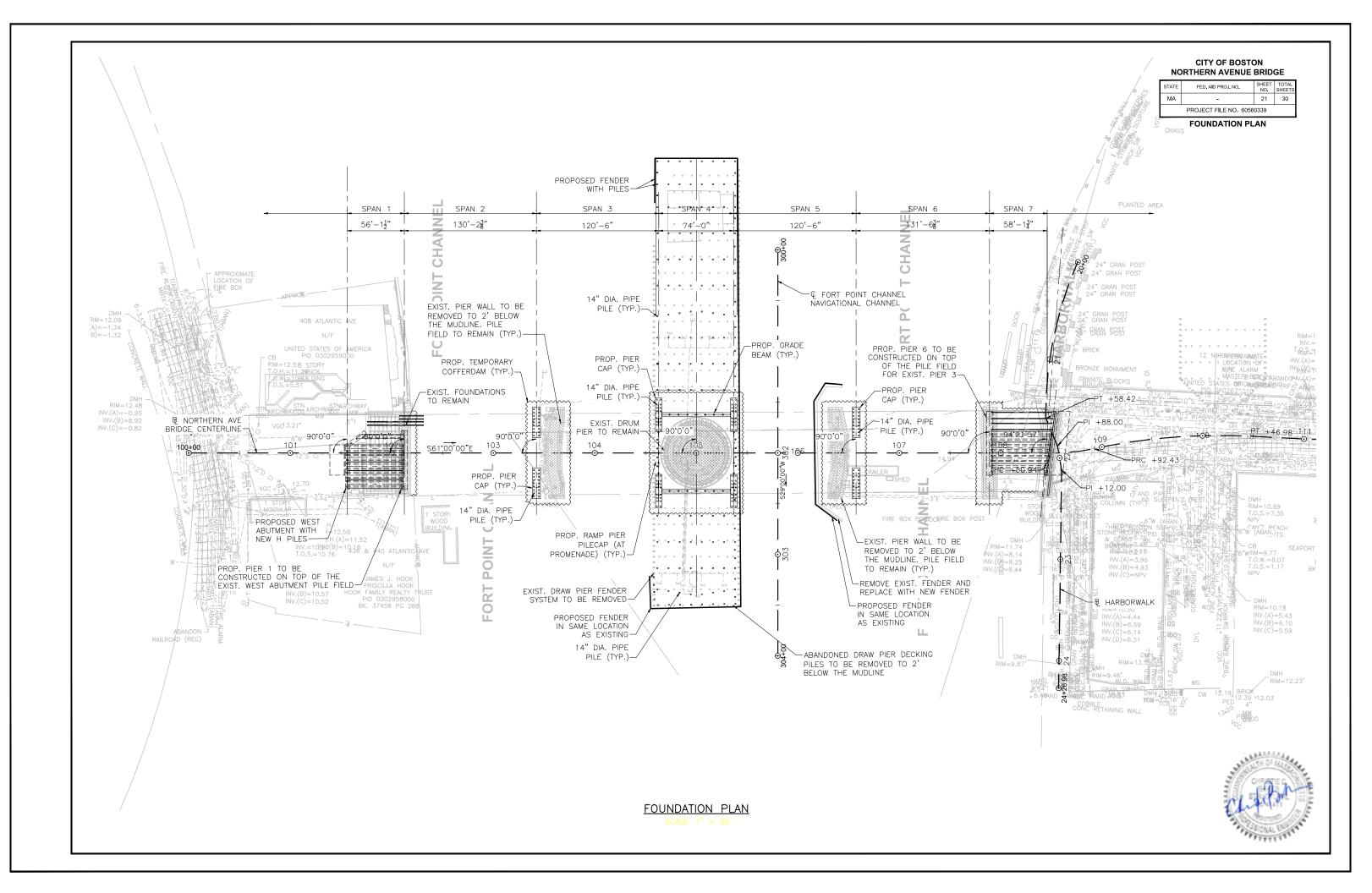
CITY OF BOSTON NORTHERN AVENUE BRIDGE

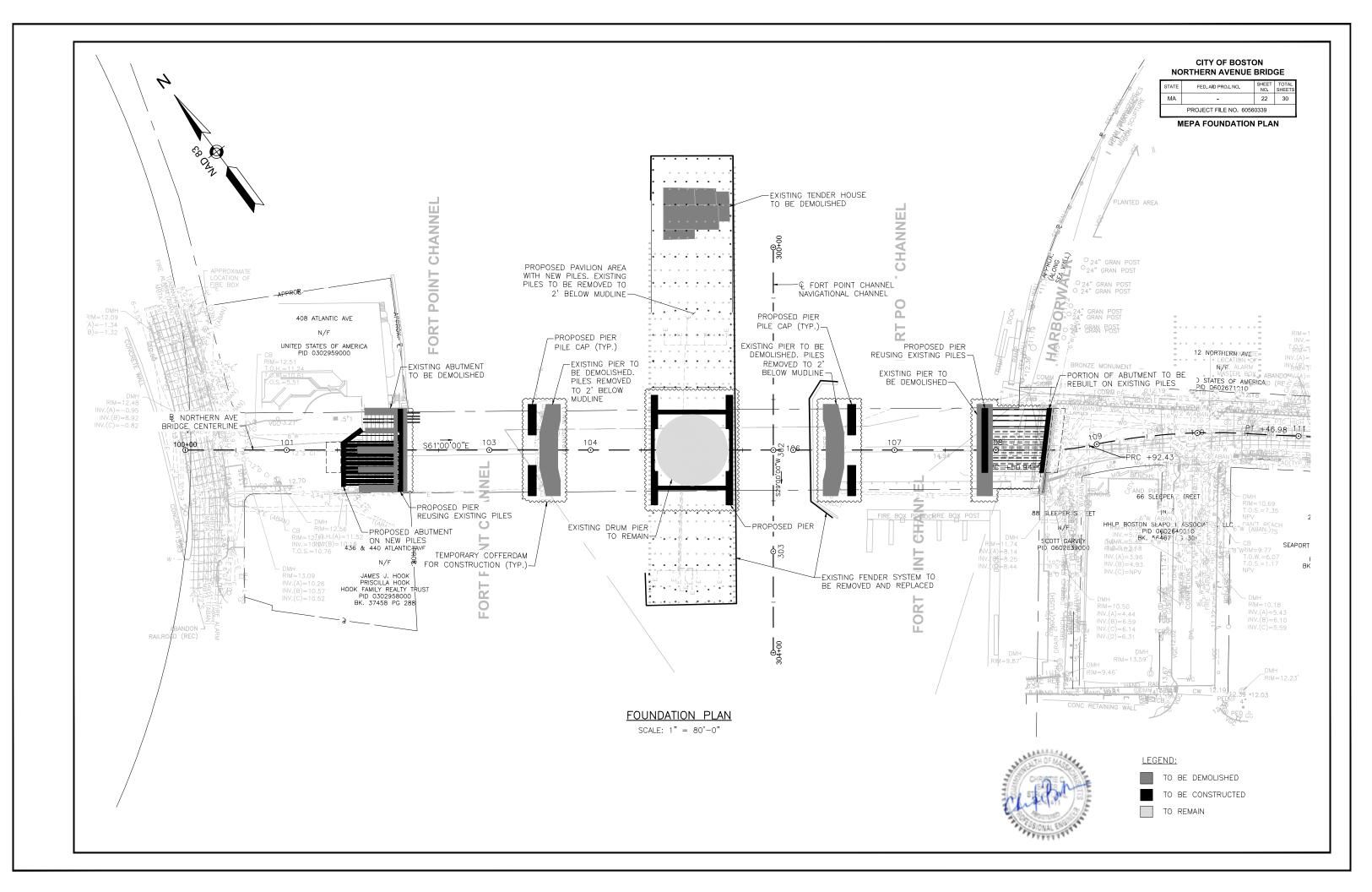
STATE	FED. AID PROJ. NO.	SHEET NO.	TOTAL SHEETS
MA	-	19	30
	PROJECT FILE NO. 6056	0339	

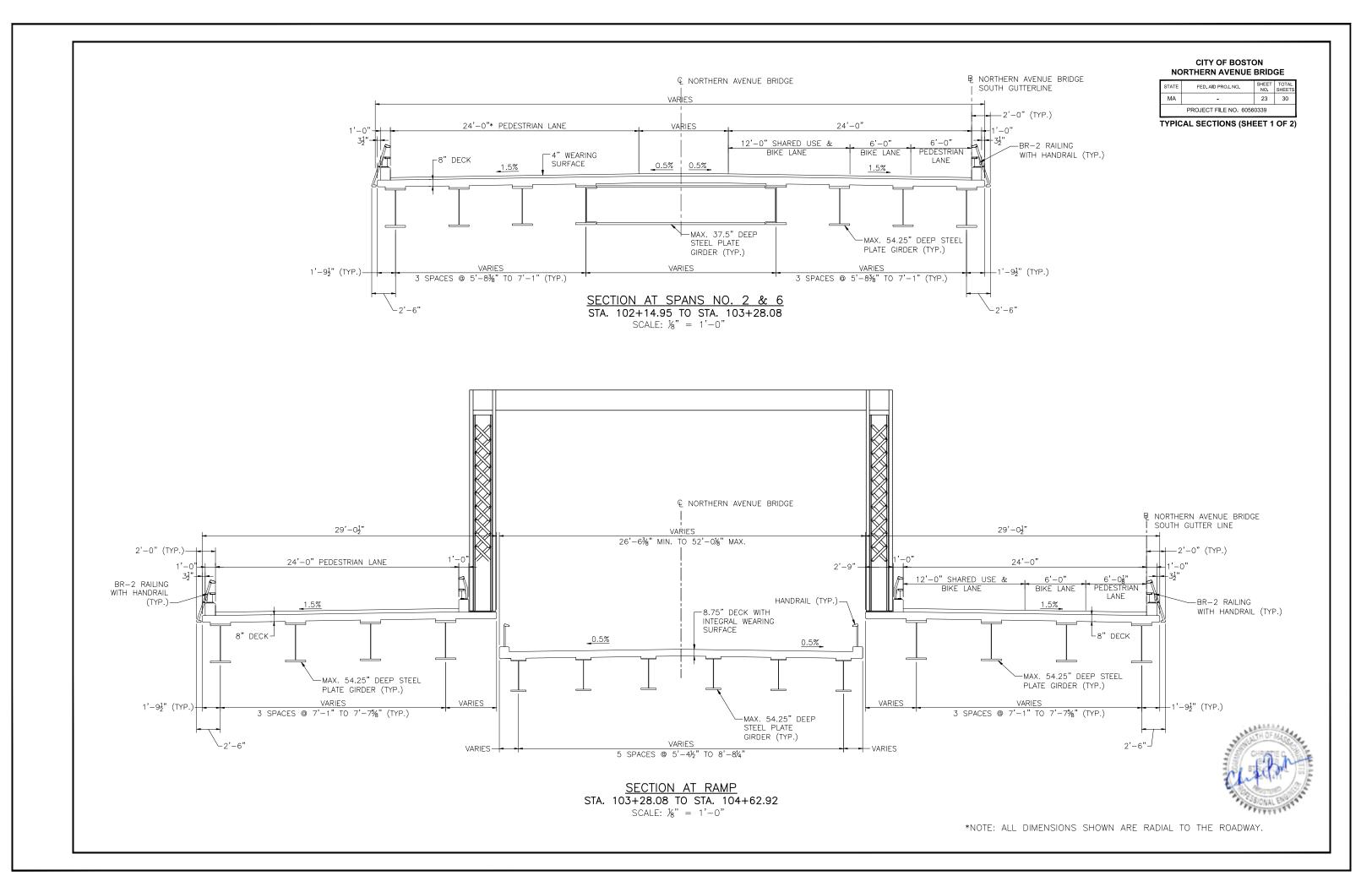
PROFILE

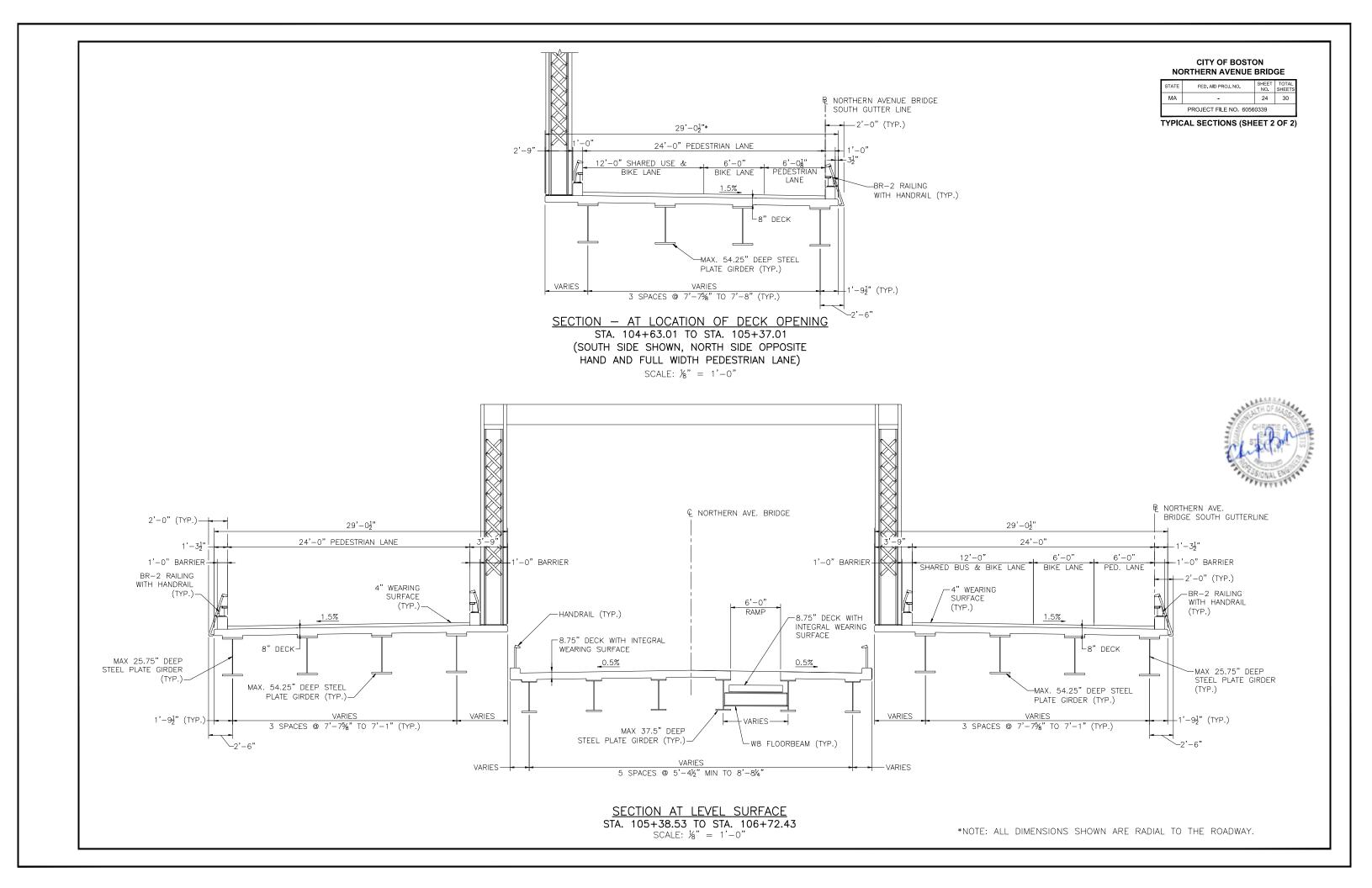


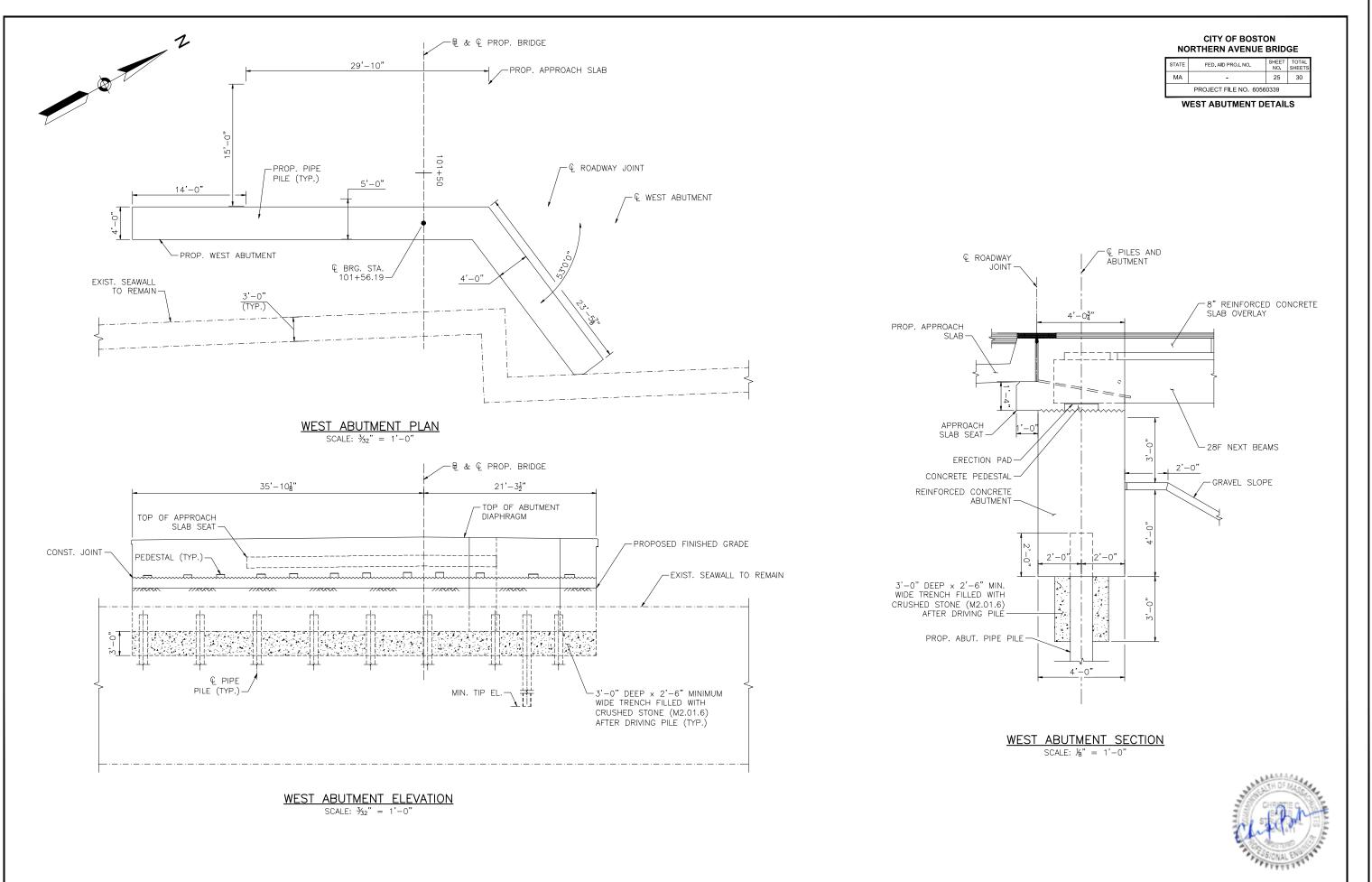


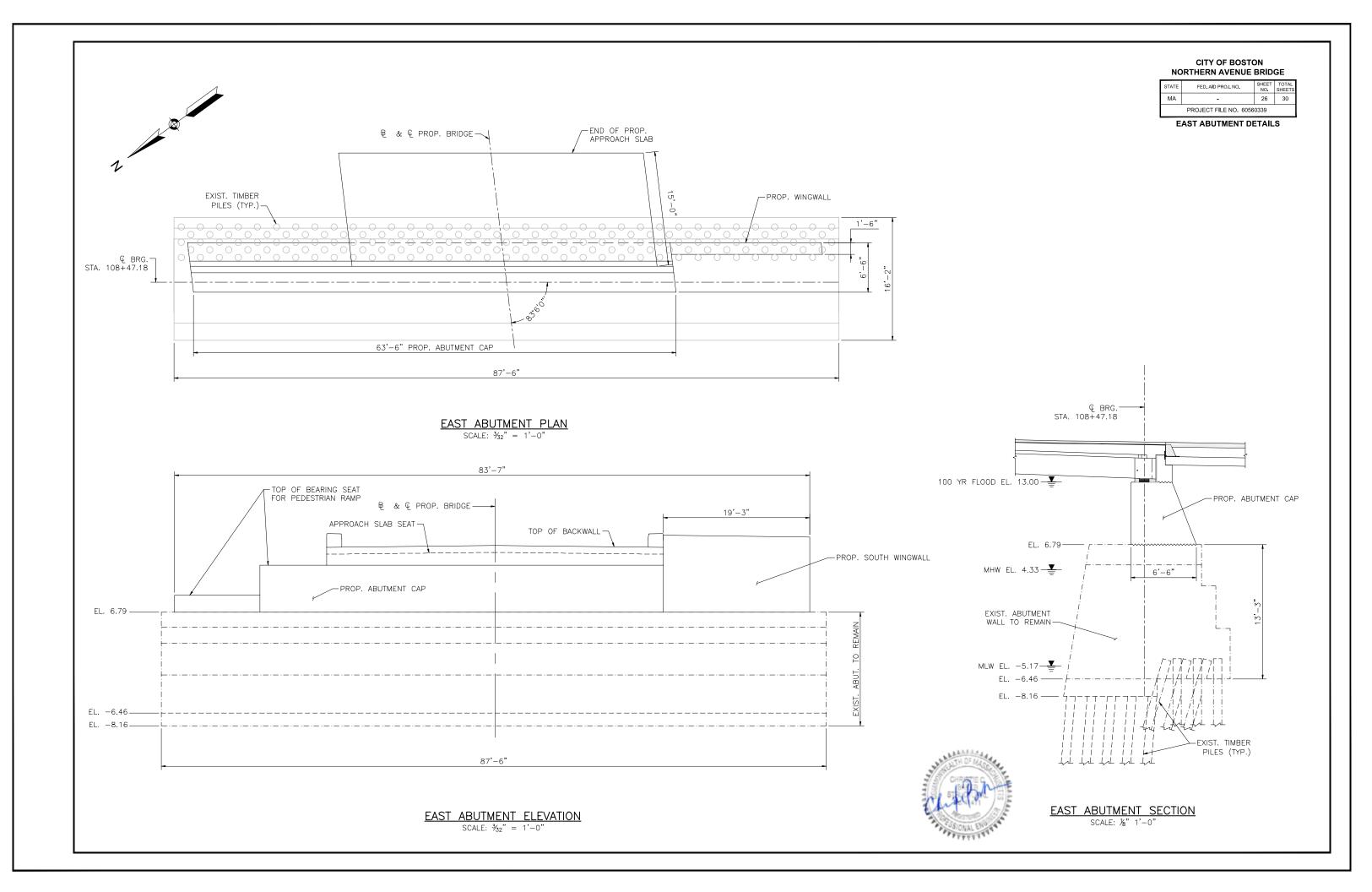


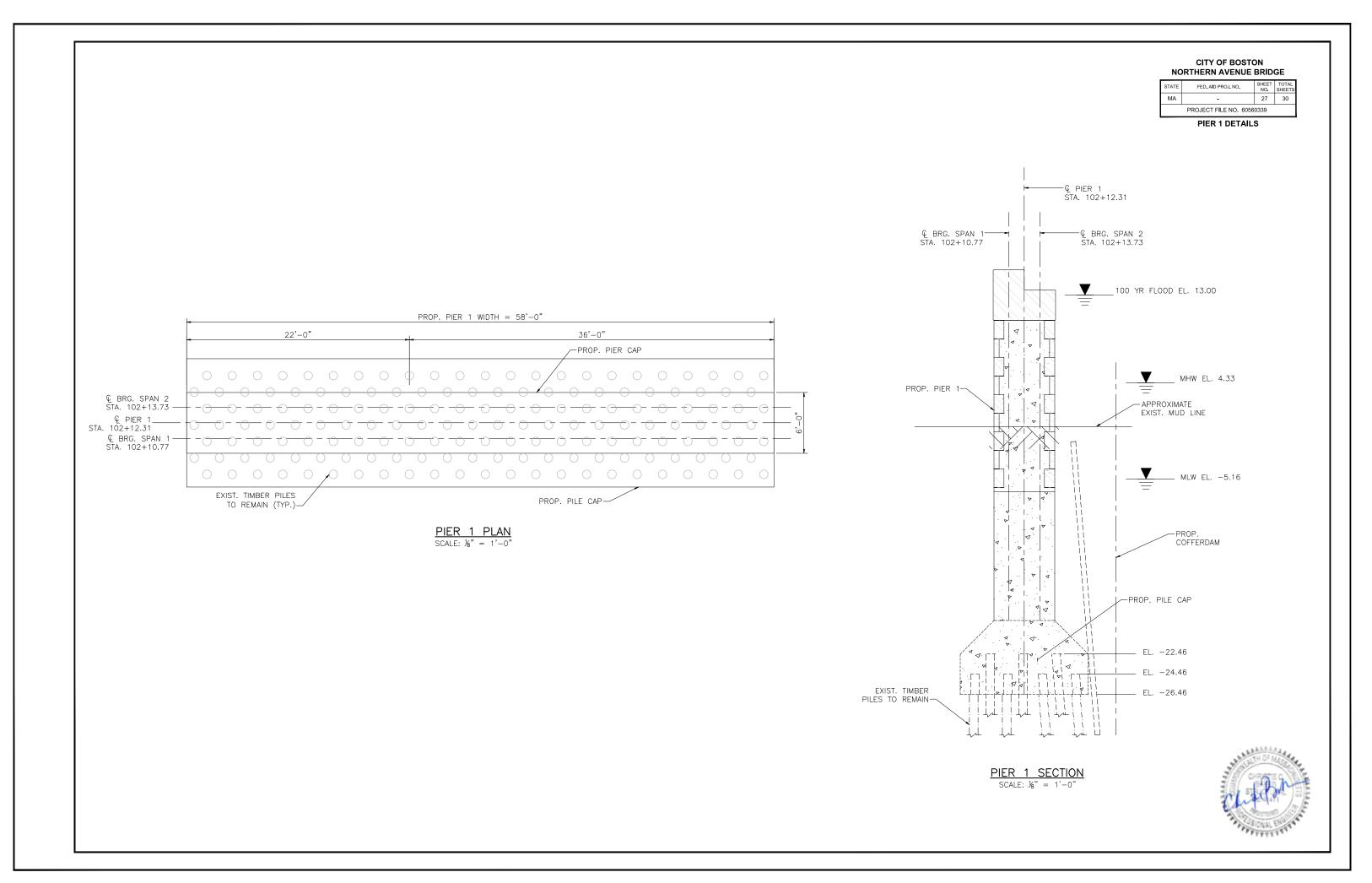


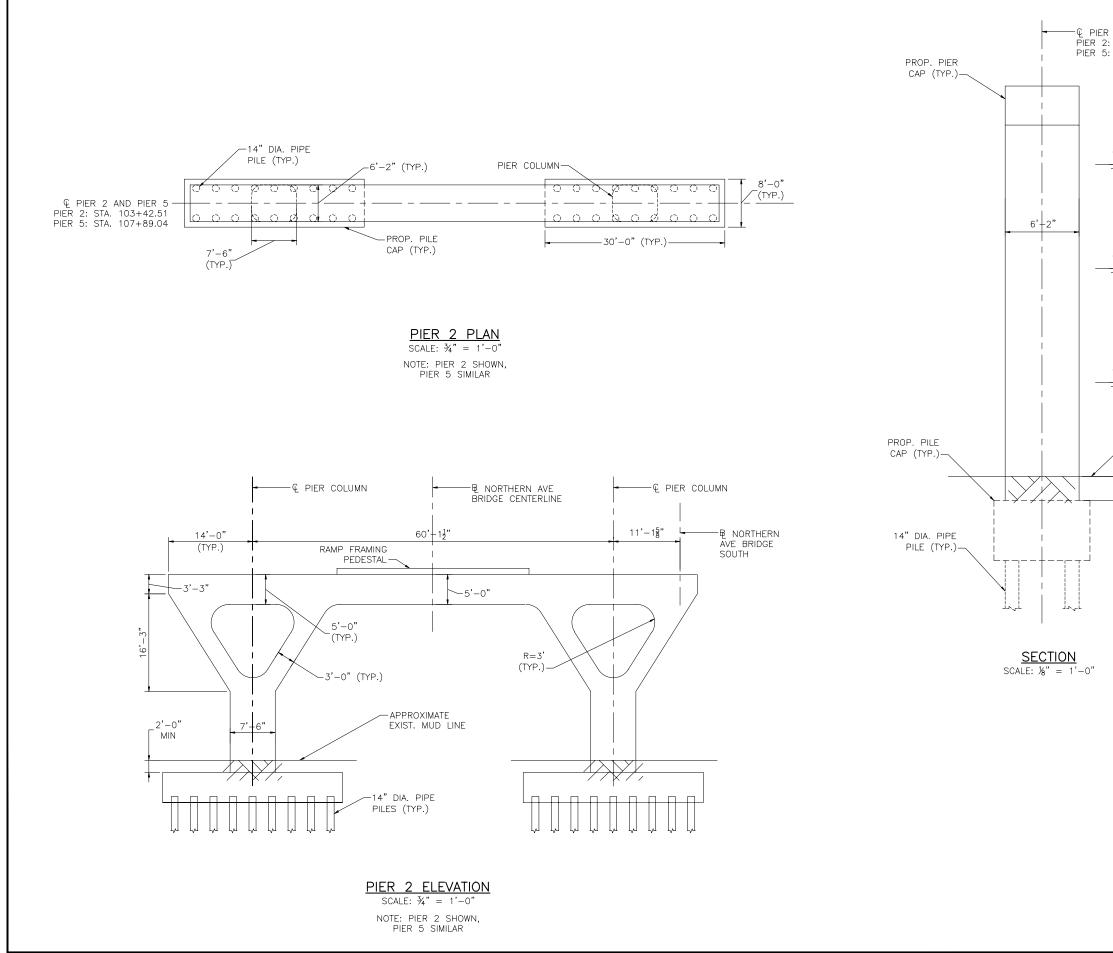




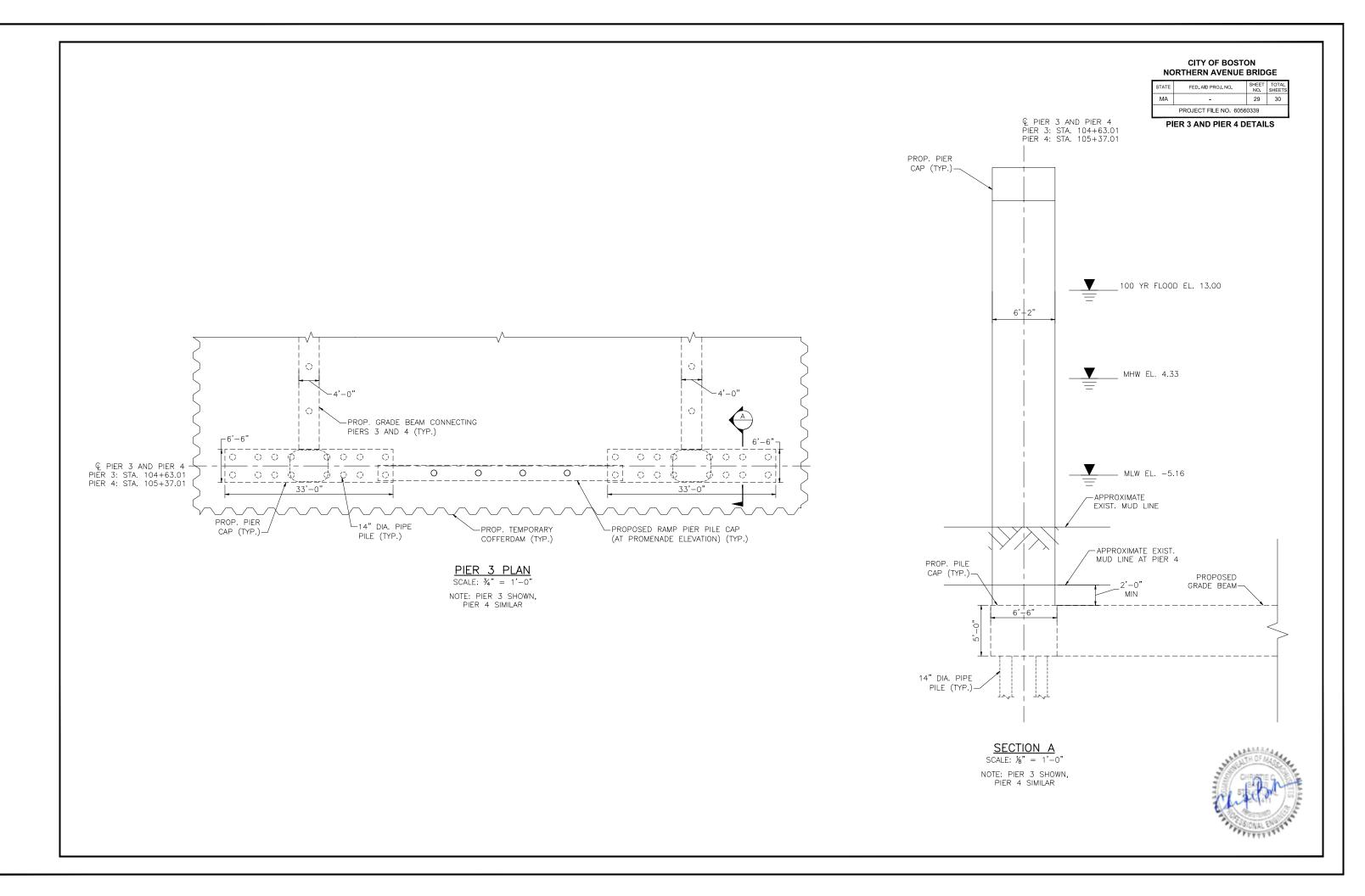








2 AND PIER 5	CITY OF BOSTON NORTHERN AVENUE BRIDGE
STA. 103+42.51 STA. 107+89.04	STATE FED. AID PROJ. NO. SHEET NO. TOTAL SHEETS MA 28 30
	PROJECT FILE NO. 60560339
	PIER 2 AND PIER 5 DETAILS
▼100 YR FLOOD EL. 13.00	
MHW EL. 4.33	
▼ MLW EL. −5.16 	
APPROXIMATE EXIST. MUD LINE	
2'-0" MIN	
	WINDLIN OF MASSES
	CHARLEN CONTRACTOR
	THE SSIONAL END THE



PROP. PIER 1-

